

Flood Hazard Overlay - Locally Verified

information (e.g. water depth and velocity) represent areas of possible inundation derived from 'Level 1' floodplain mapping from the Queensland Reconstruction Authority and are subject to further investigation for flood

Digital Cadastral Database (DCDB) is provided by the State of Queensland and is current as at May 2013. Flood information is derived from a compilation of Level 1, 2 and 3 flood hazard information prepared by the Queensland Reconstruction Authority (Level 1 data -2012) and BMT WBM (Level 2 - 2013 and Level 3 -2014). For further information on the varying levels of flood information included in this mapping suite please refer to http://qldreconstruction.org.au/publicationsguides/land-use-planning/planning-for-stronger-more-

Balonne Shire Council and/or the entities involved in the preparation of this data give no warranty in relation to the data (including accuracy, reliability, completeness or suitability) and accept no liability (including without limit, liability in negligence, for any loss, damage or costs (including consequential damage) relating to any use of this data. Balonne Shire Council has sourced this data from external agencies to support a greater awareness of potential flood hazard. These maps are produced with the best available information at the time of publication however larger floods can and may occur and therefore use of this data should be used with precaution.

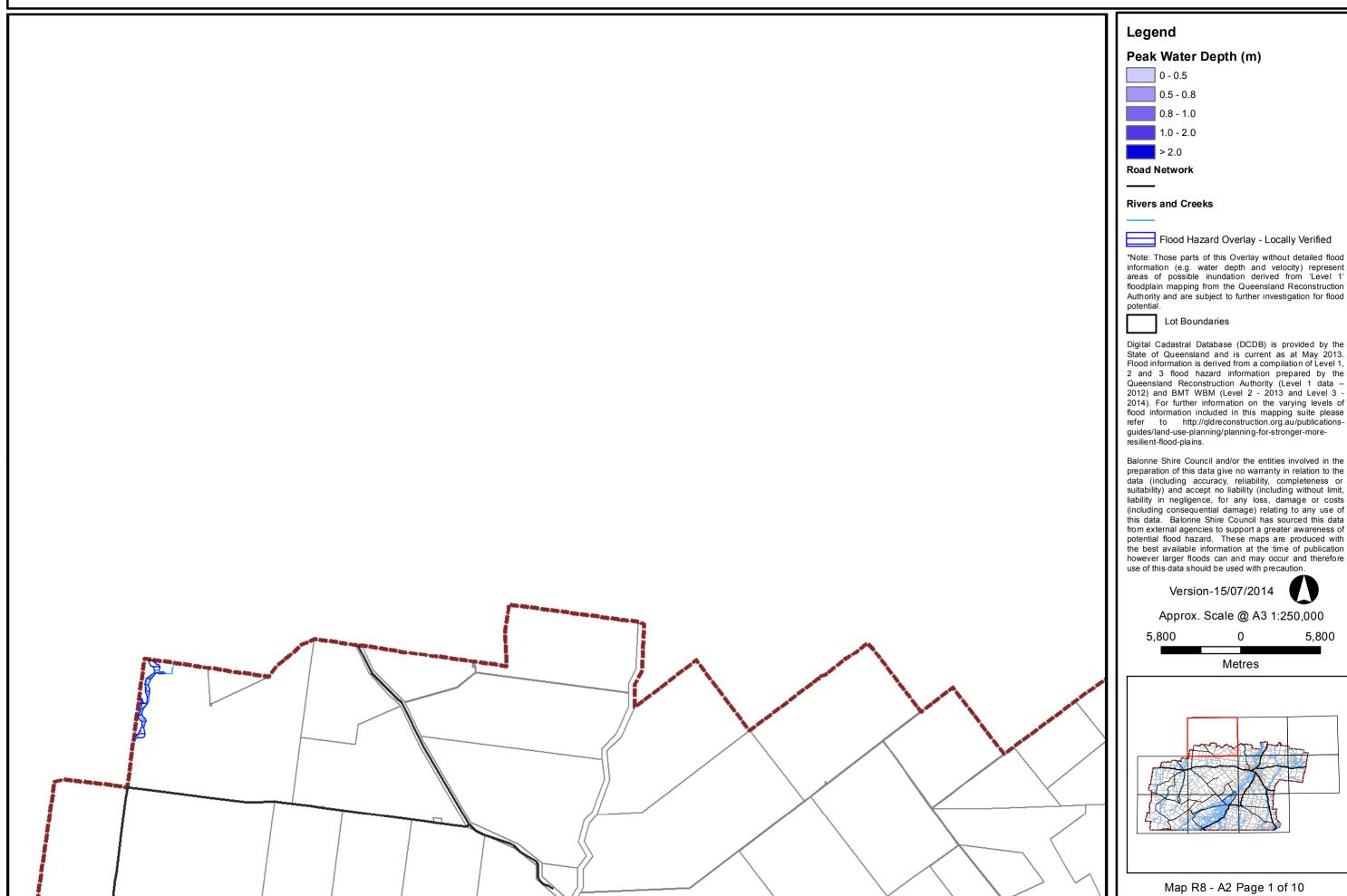


23,000

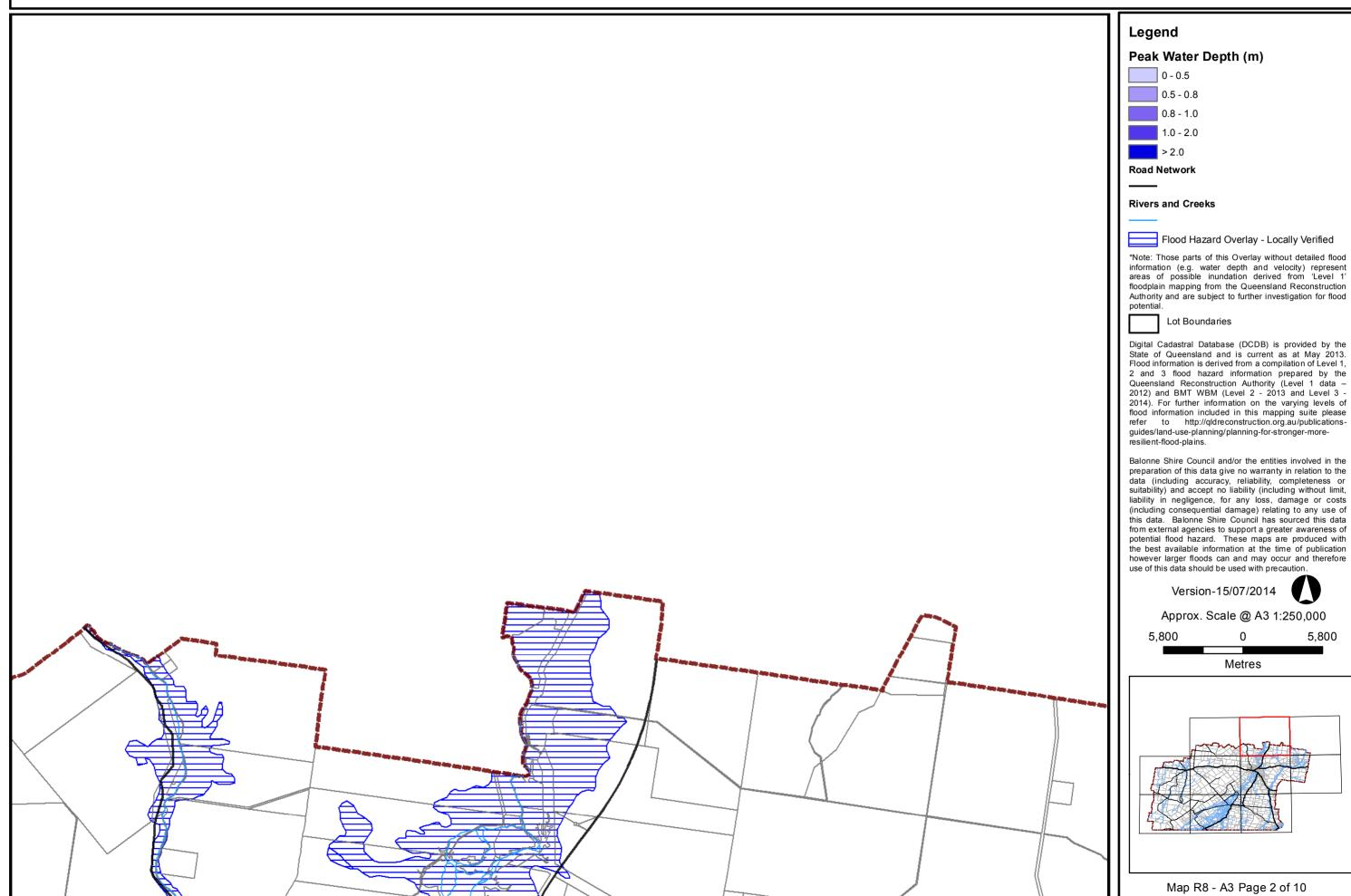
Approx. Scale @ A3 1:1,050,000

R8 Flood Hazard Overlay – Index Map

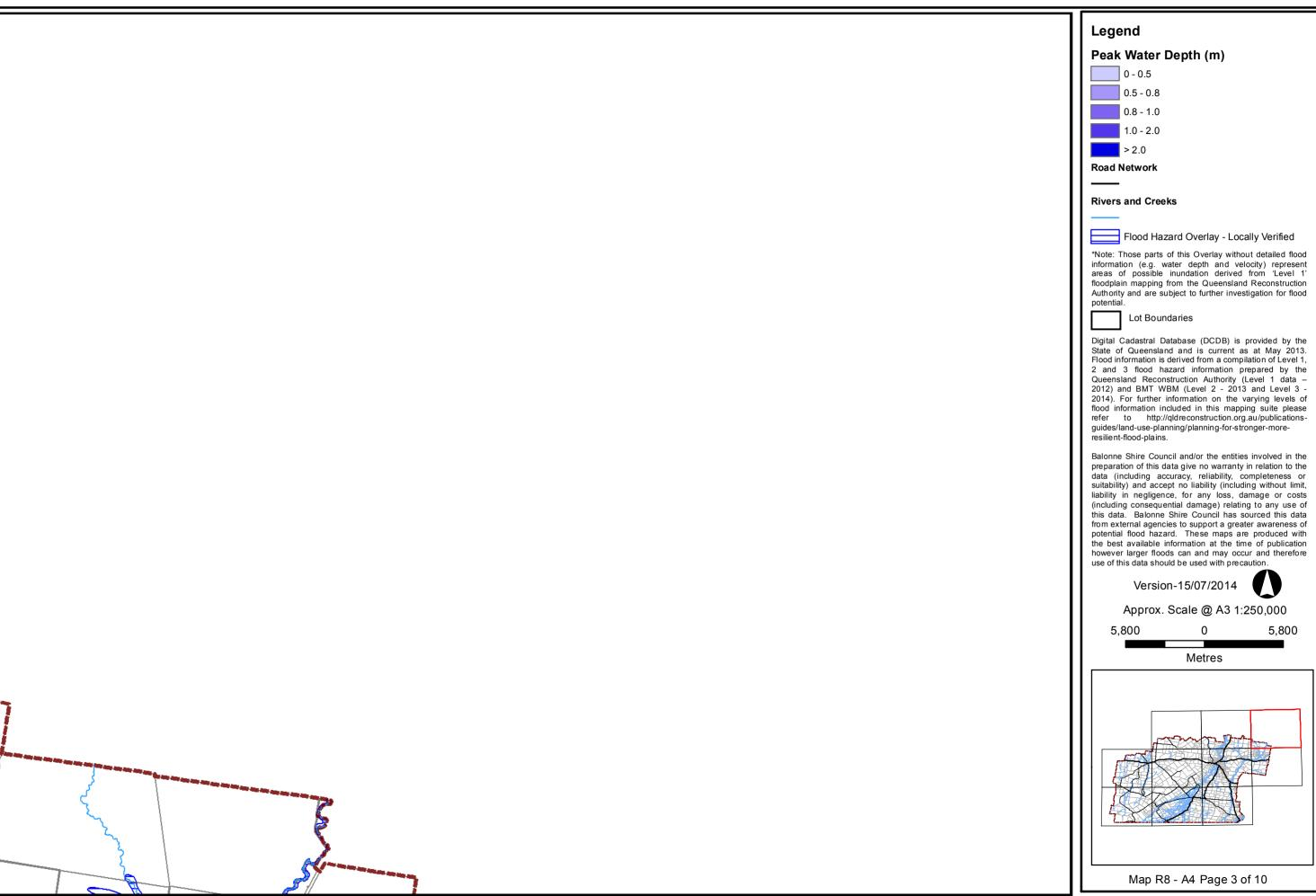




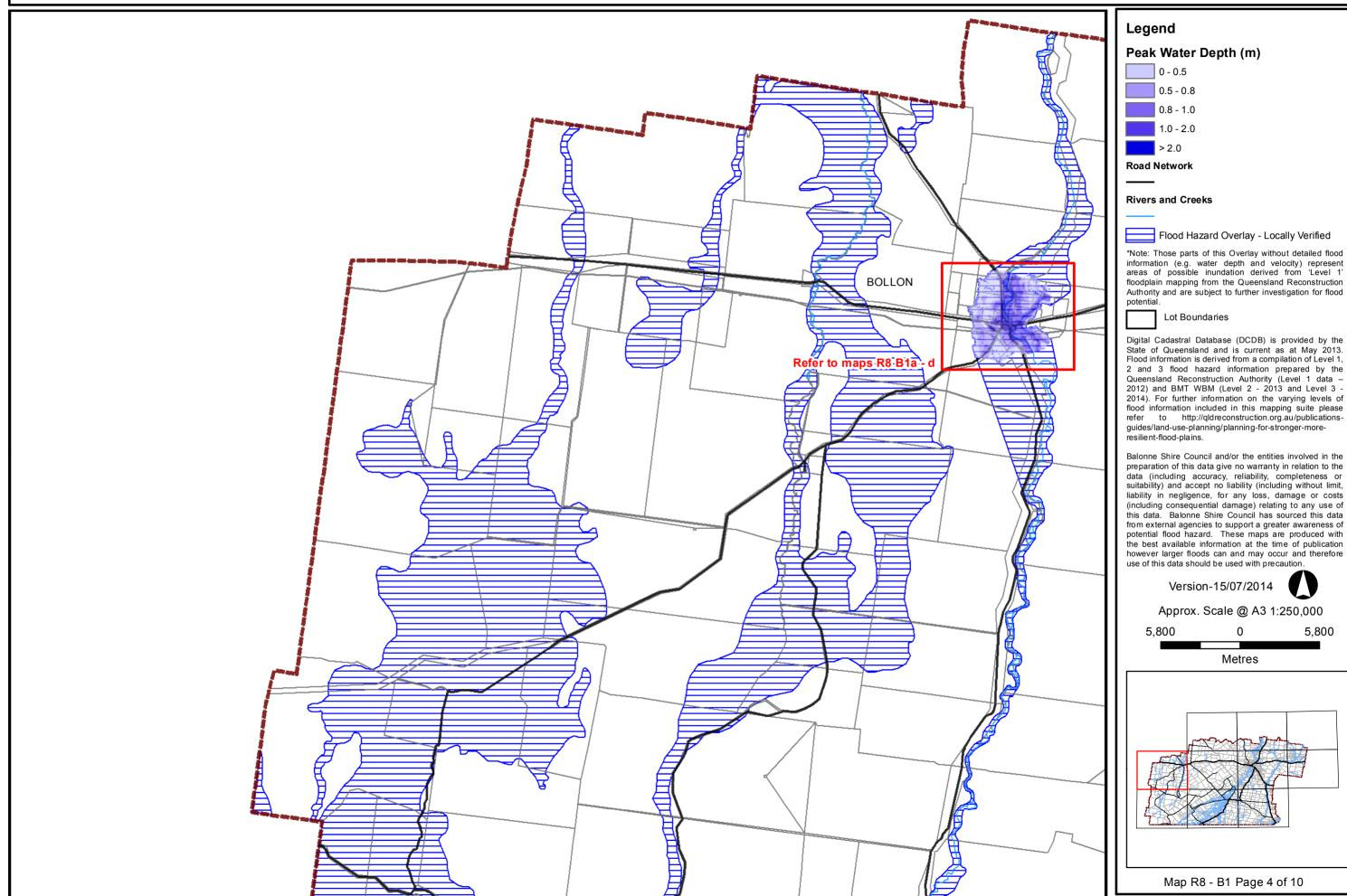




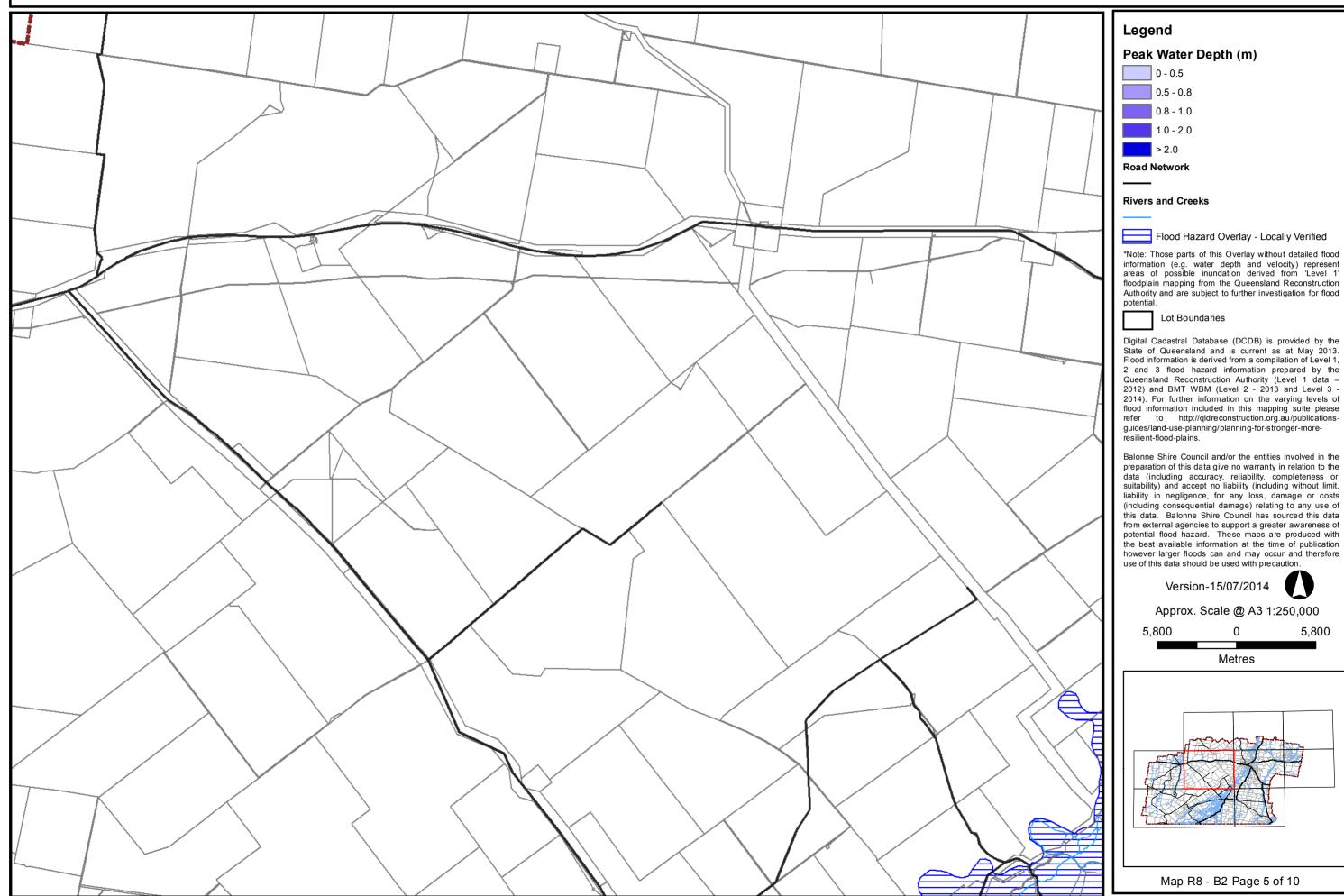




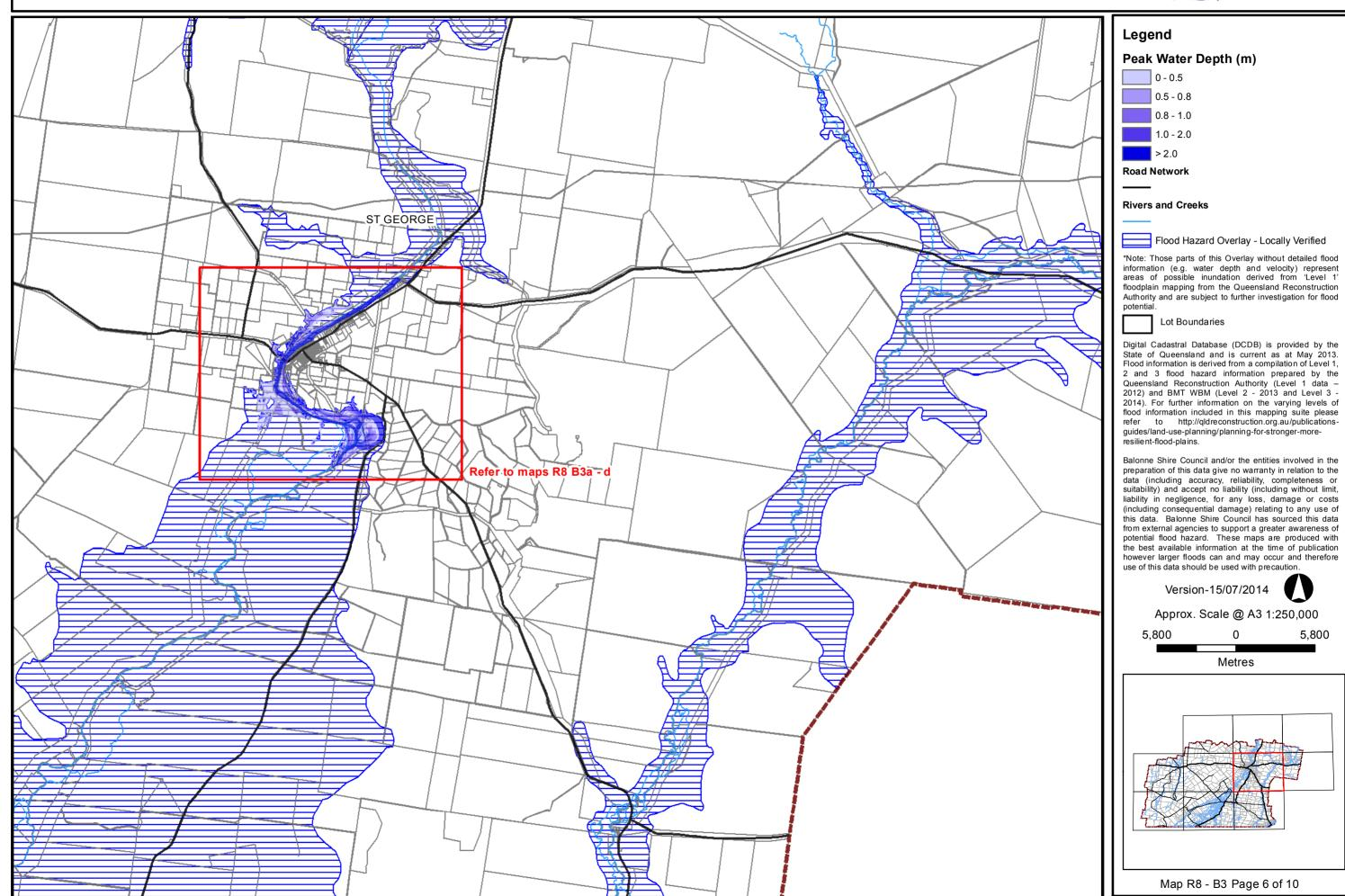




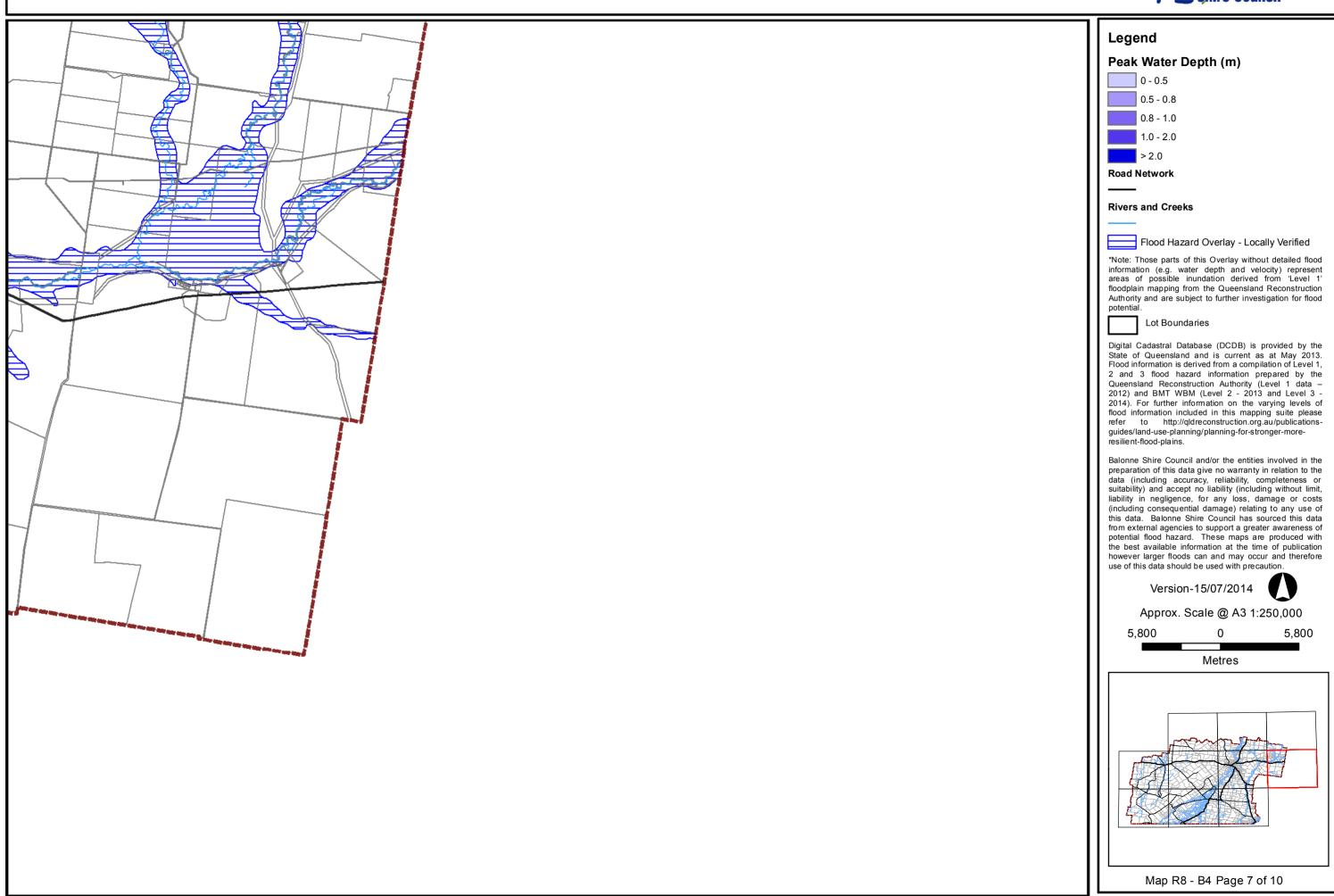




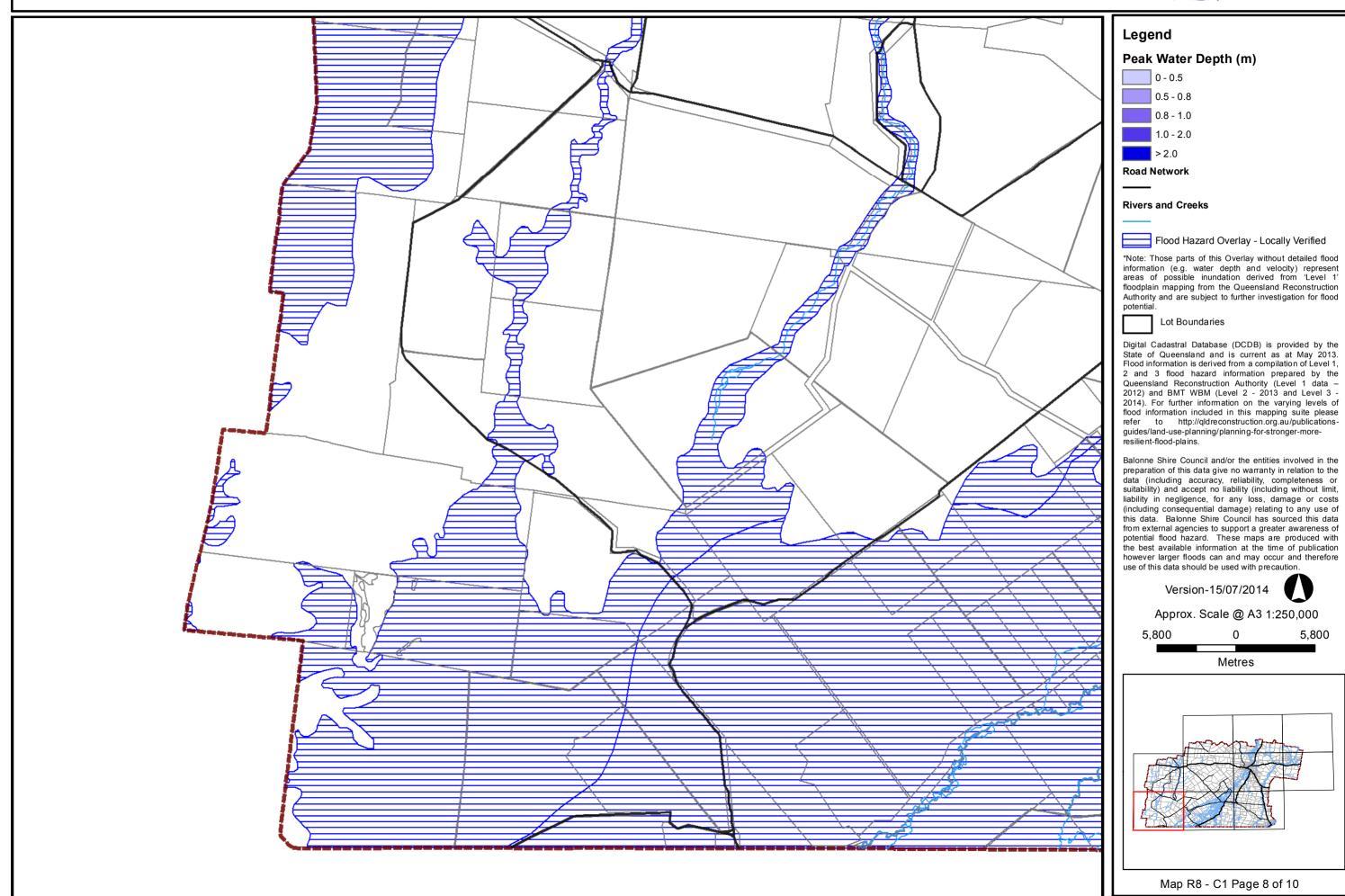




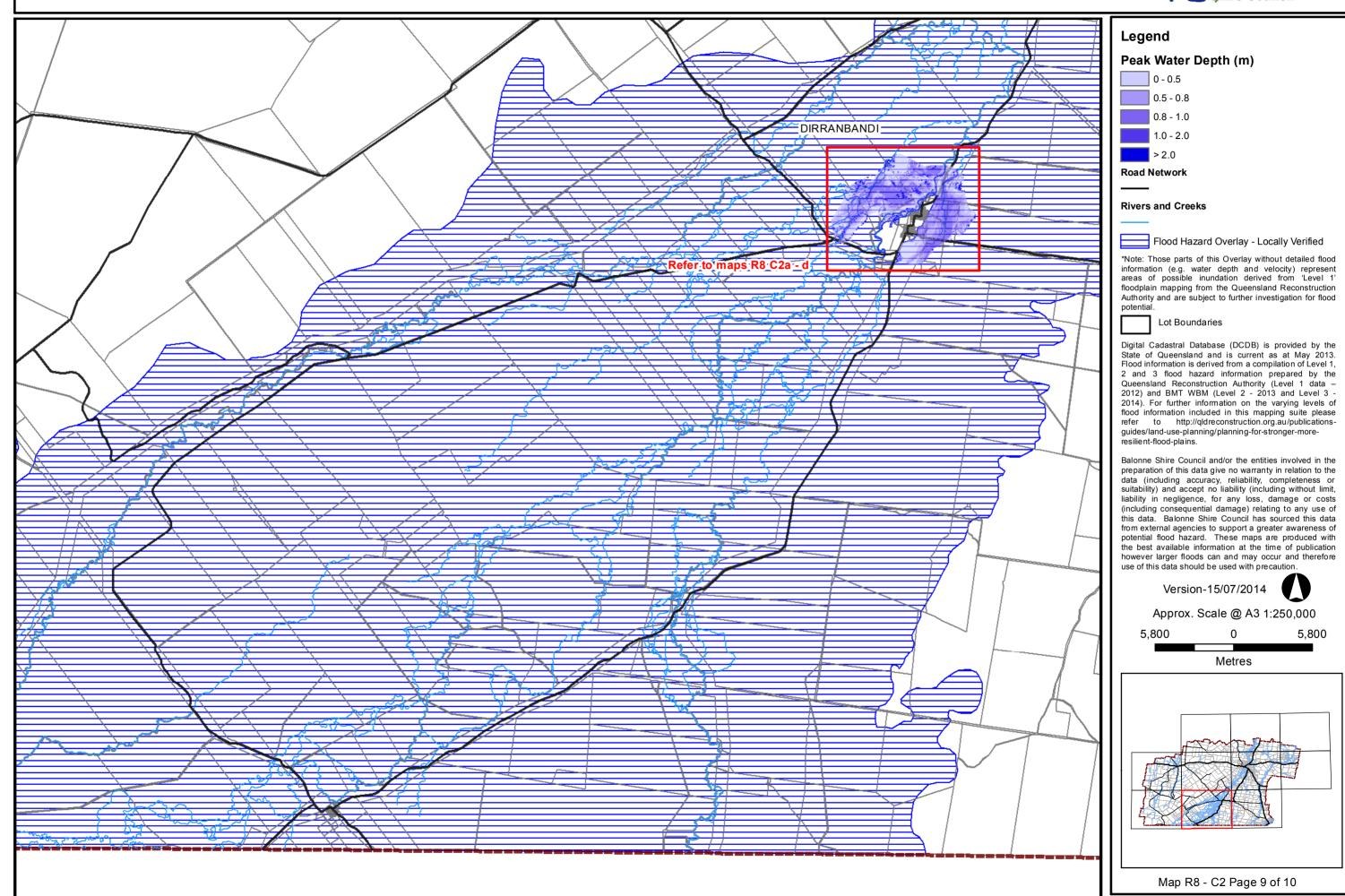




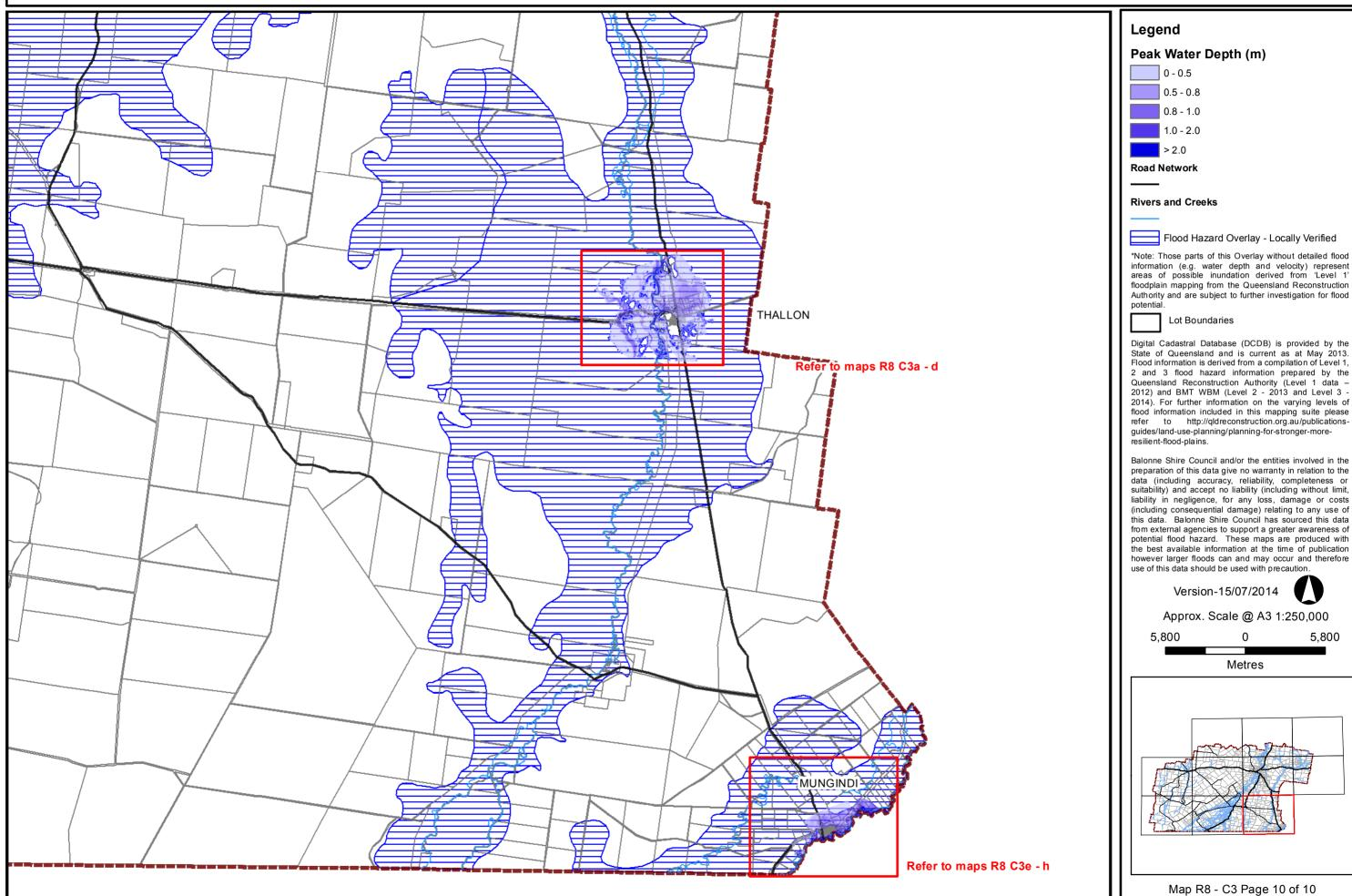






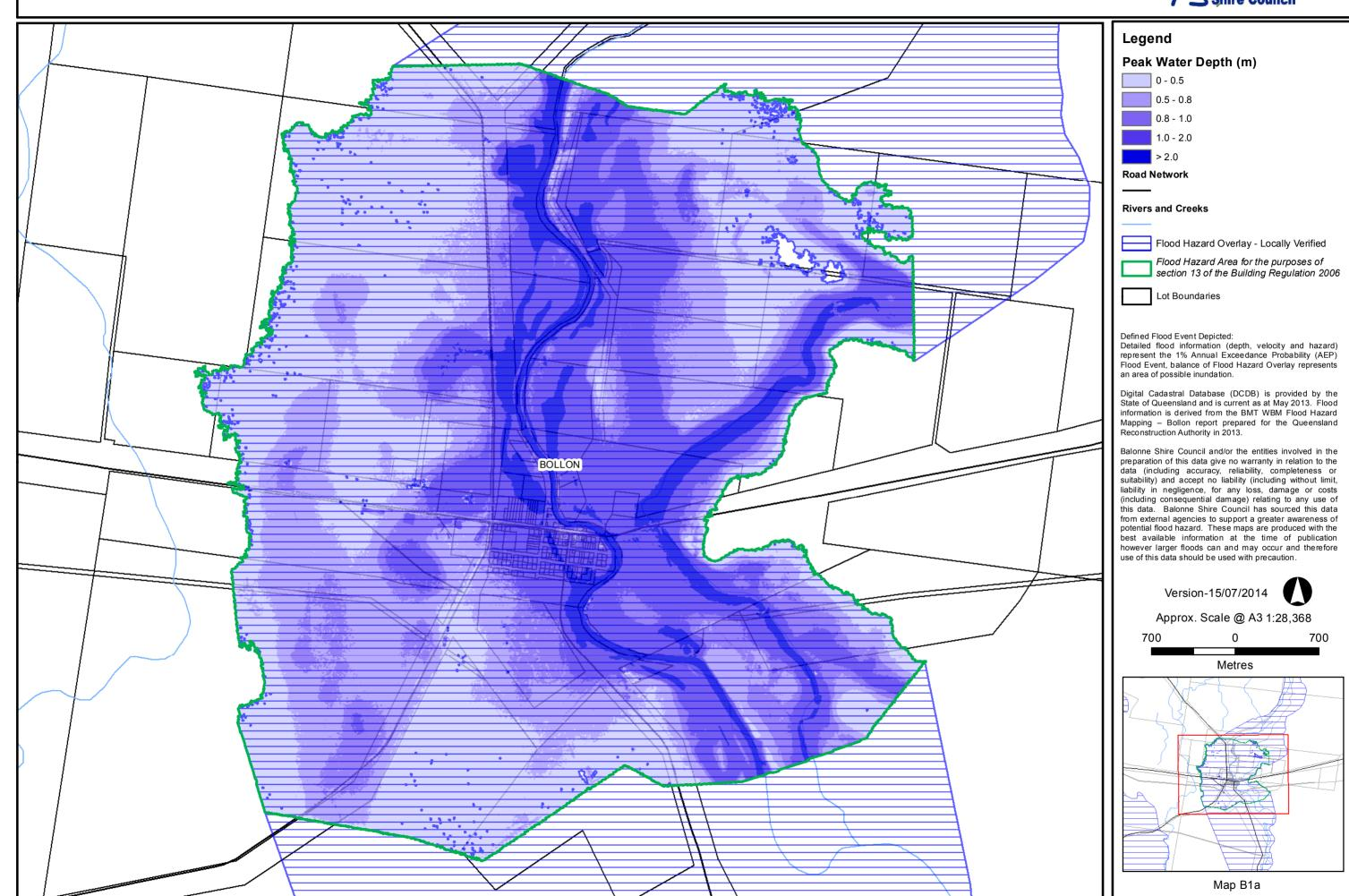






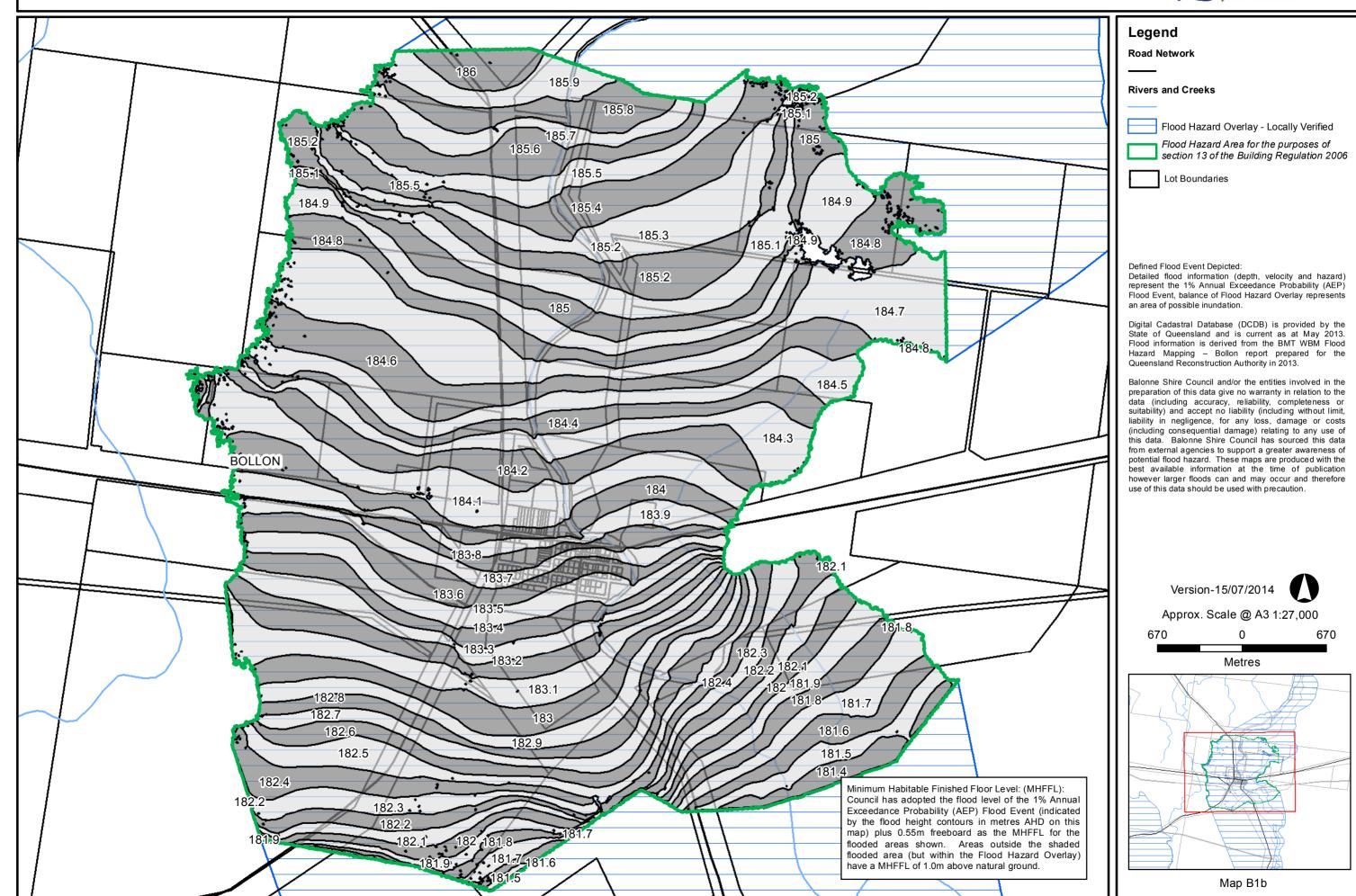
#### BALONNE SHIRE COUNCIL MAP B1A - DEFINED FLOOD LEVEL - BOLLON





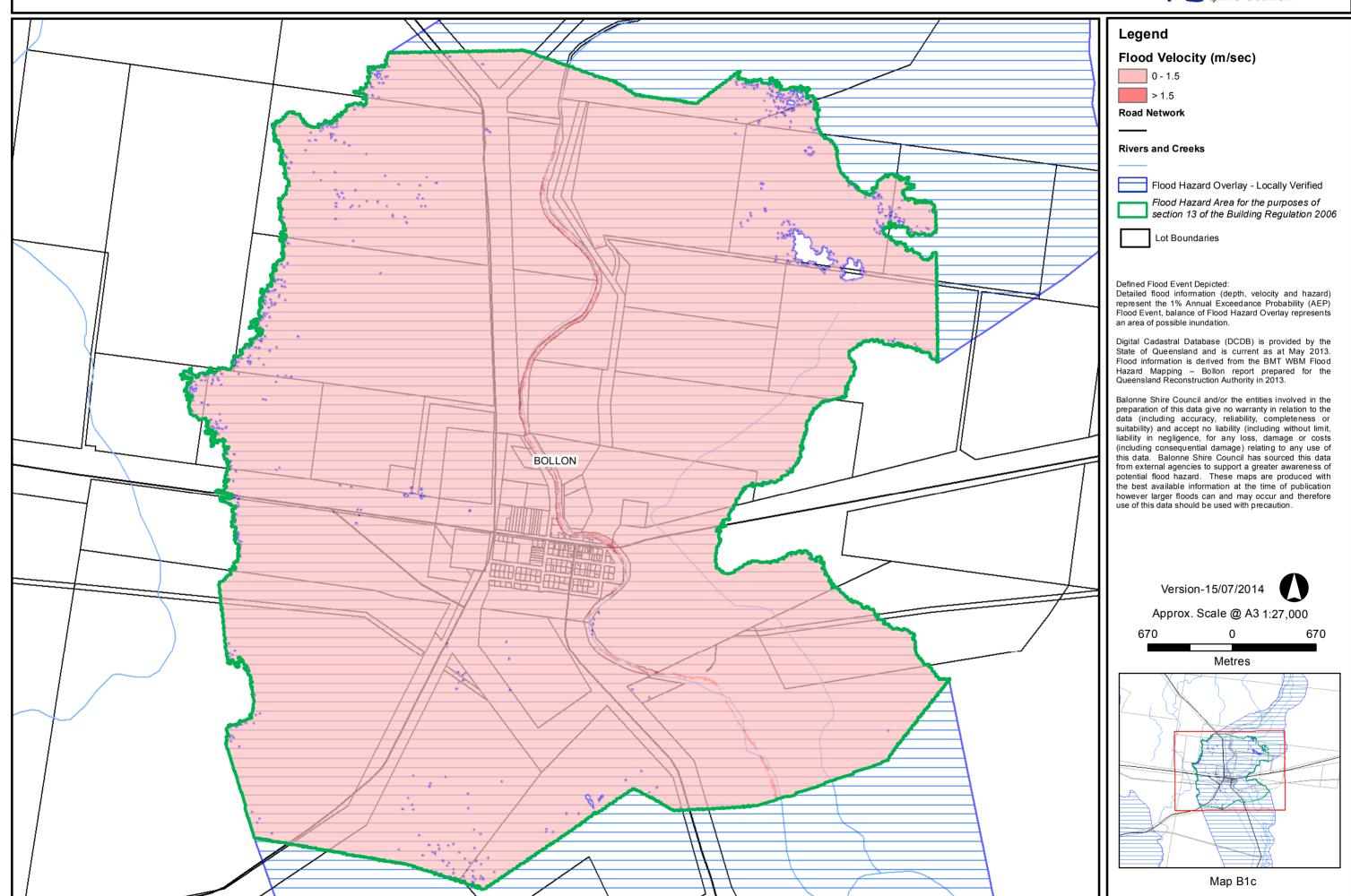
#### BALONNE SHIRE COUNCIL MAP B1B - MINIMUM HABITABLE FINISHED FLOOR LEVELS - BOLLON





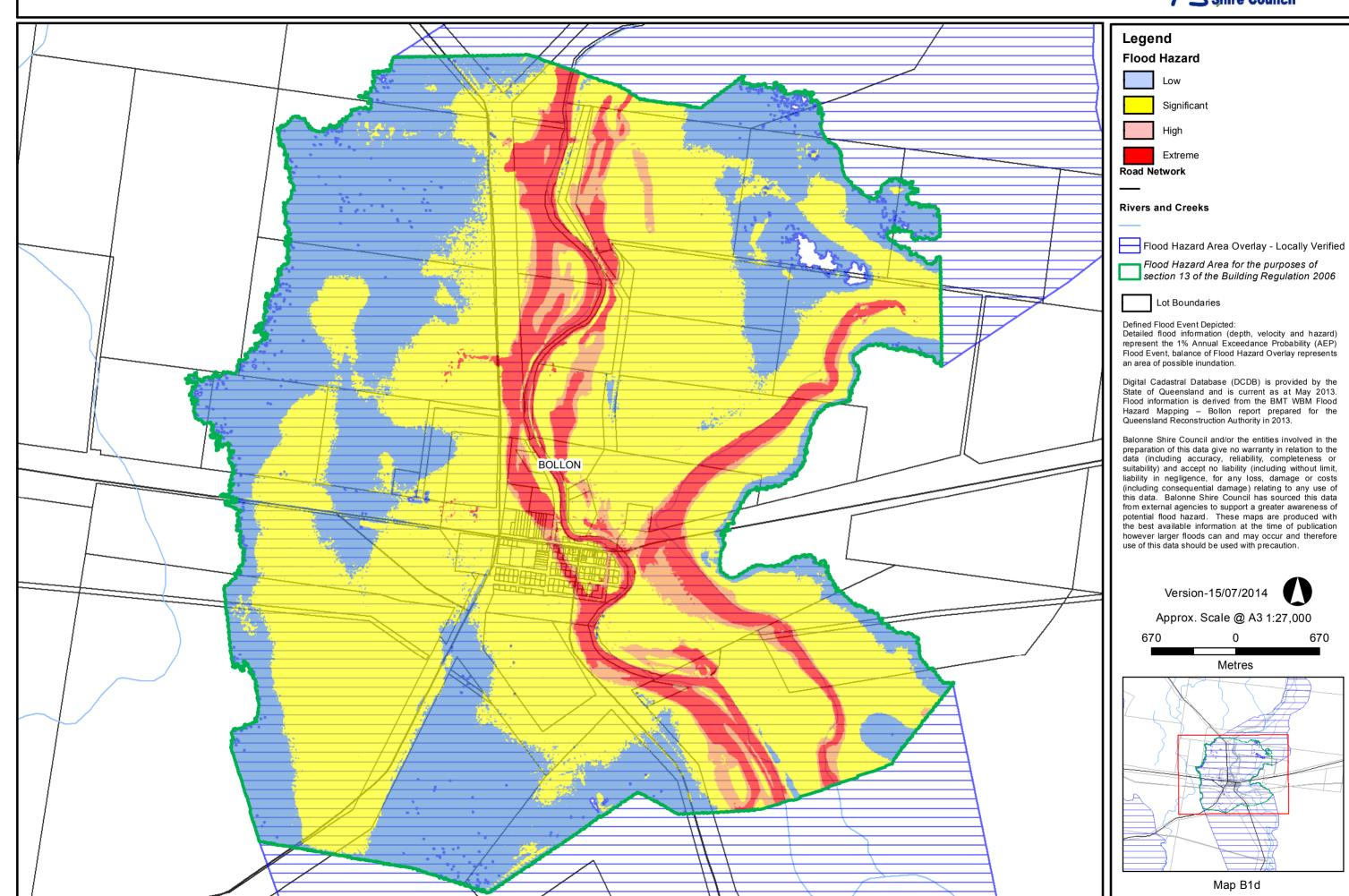
#### BALONNE SHIRE COUNCIL MAP B1C - FLOOD VELOCITY - BOLLON





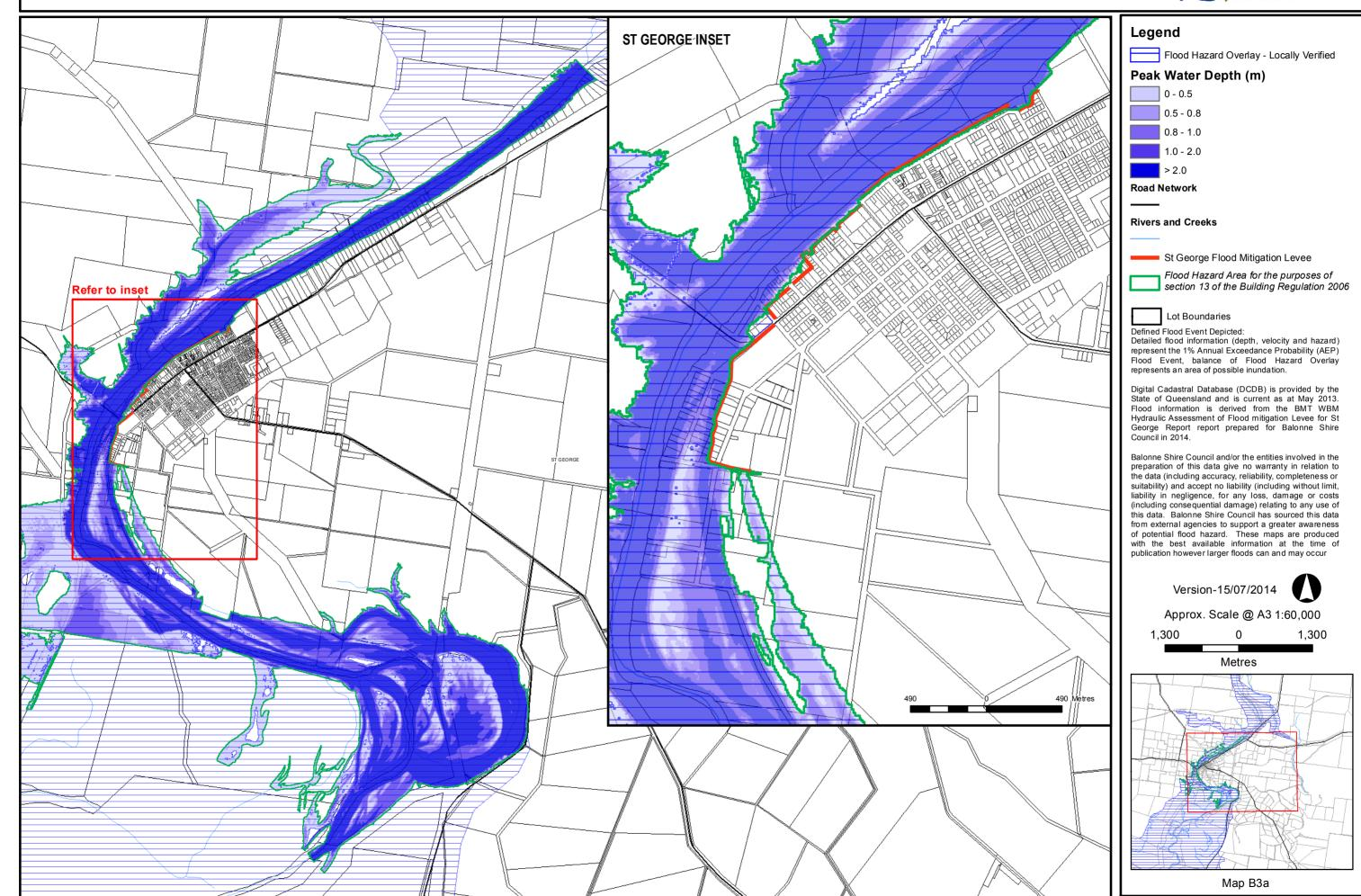
## BALONNE SHIRE COUNCIL MAP B1D - FLOOD HAZARD - BOLLON





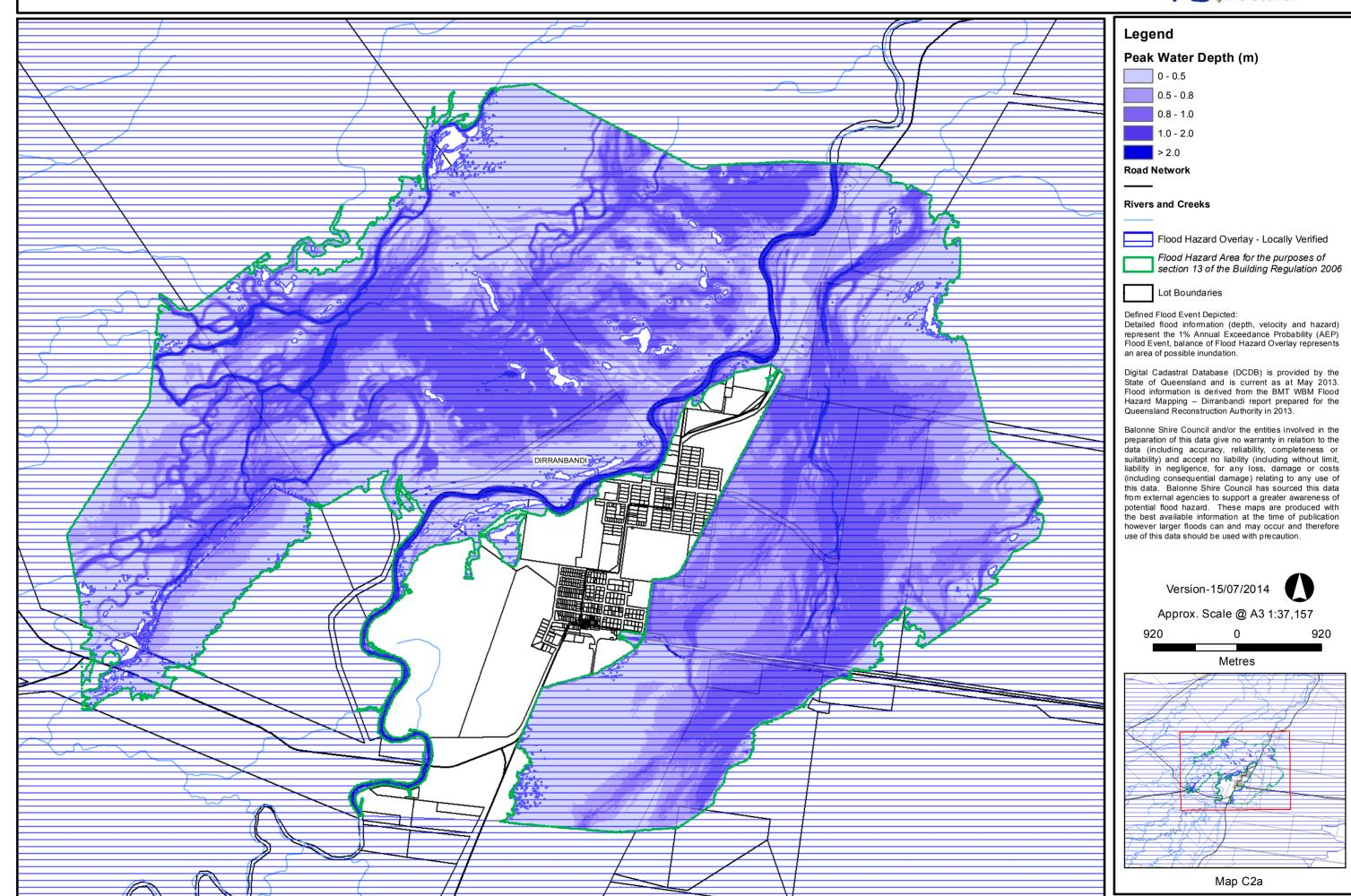
#### BALONNE SHIRE COUNCIL MAP B3A - DEFINED FLOOD LEVEL - ST GEORGE





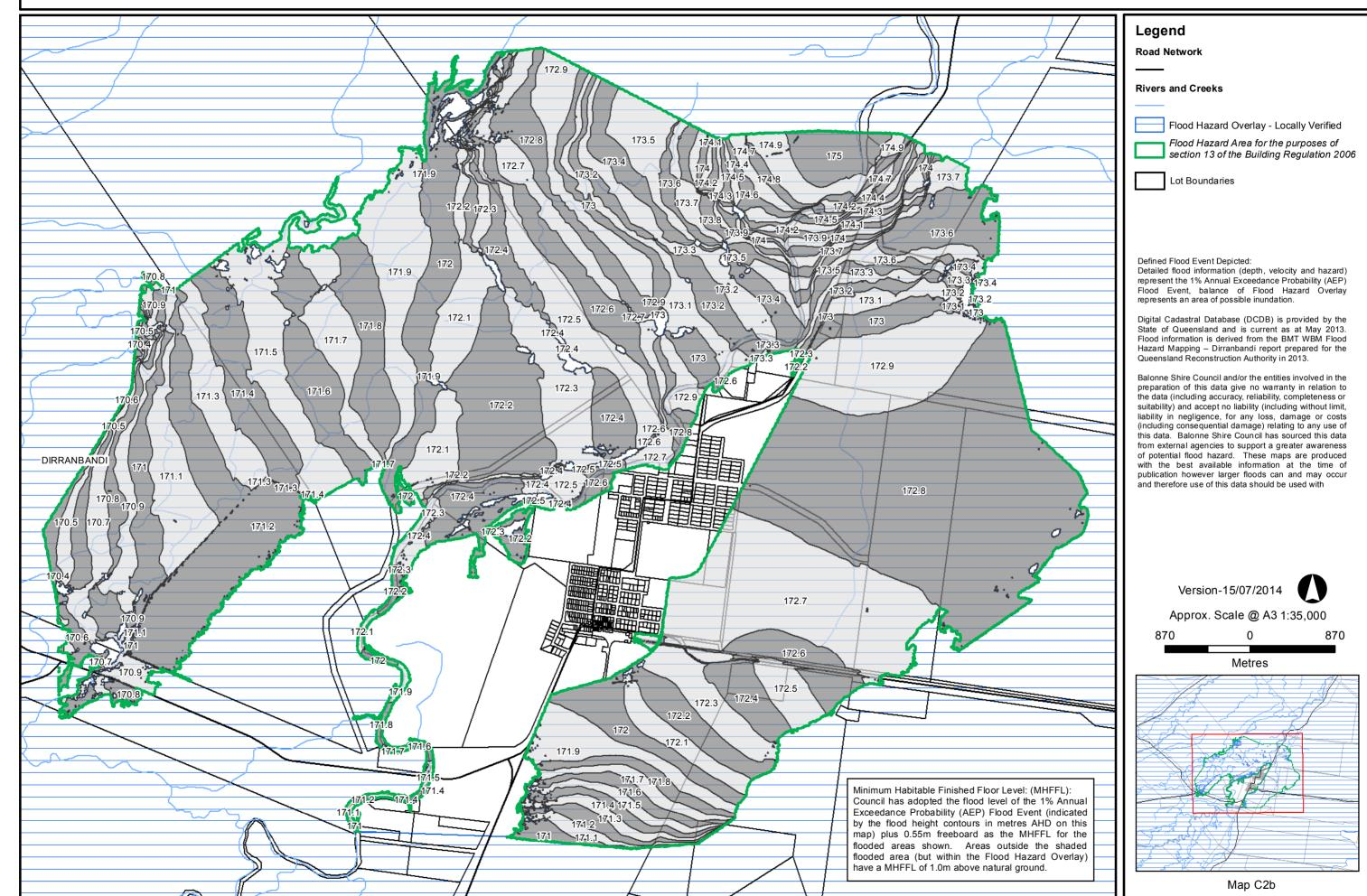
# BALONNE SHIRE COUNCIL MAP C2A - DEFINED FLOOD LEVEL - DIRRANBANDI





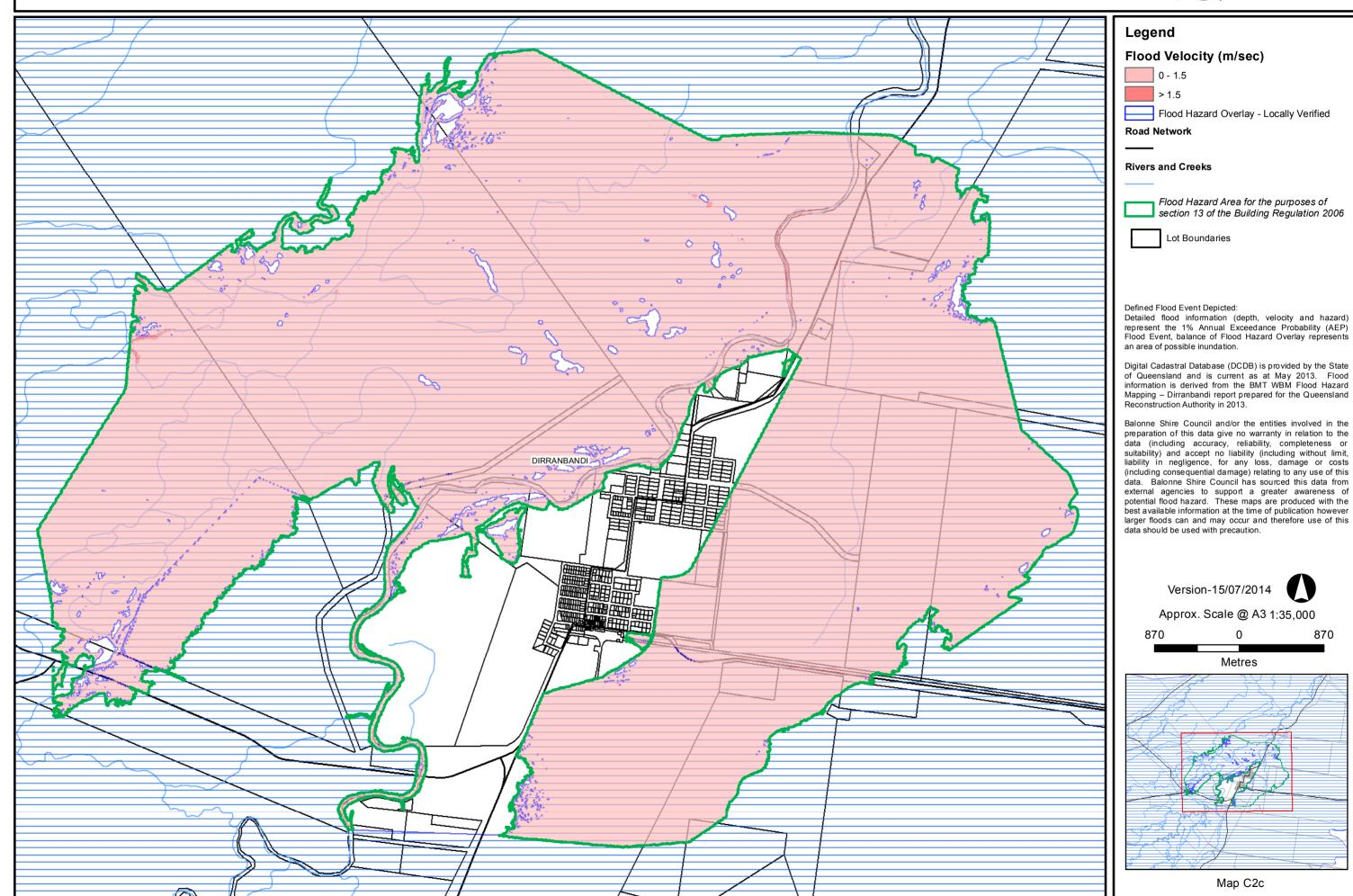
#### BALONNE SHIRE COUNCIL MAP C2B - MINIMUM HABITABLE FINISHED FLOOR LEVELS - DIRRANBANDI





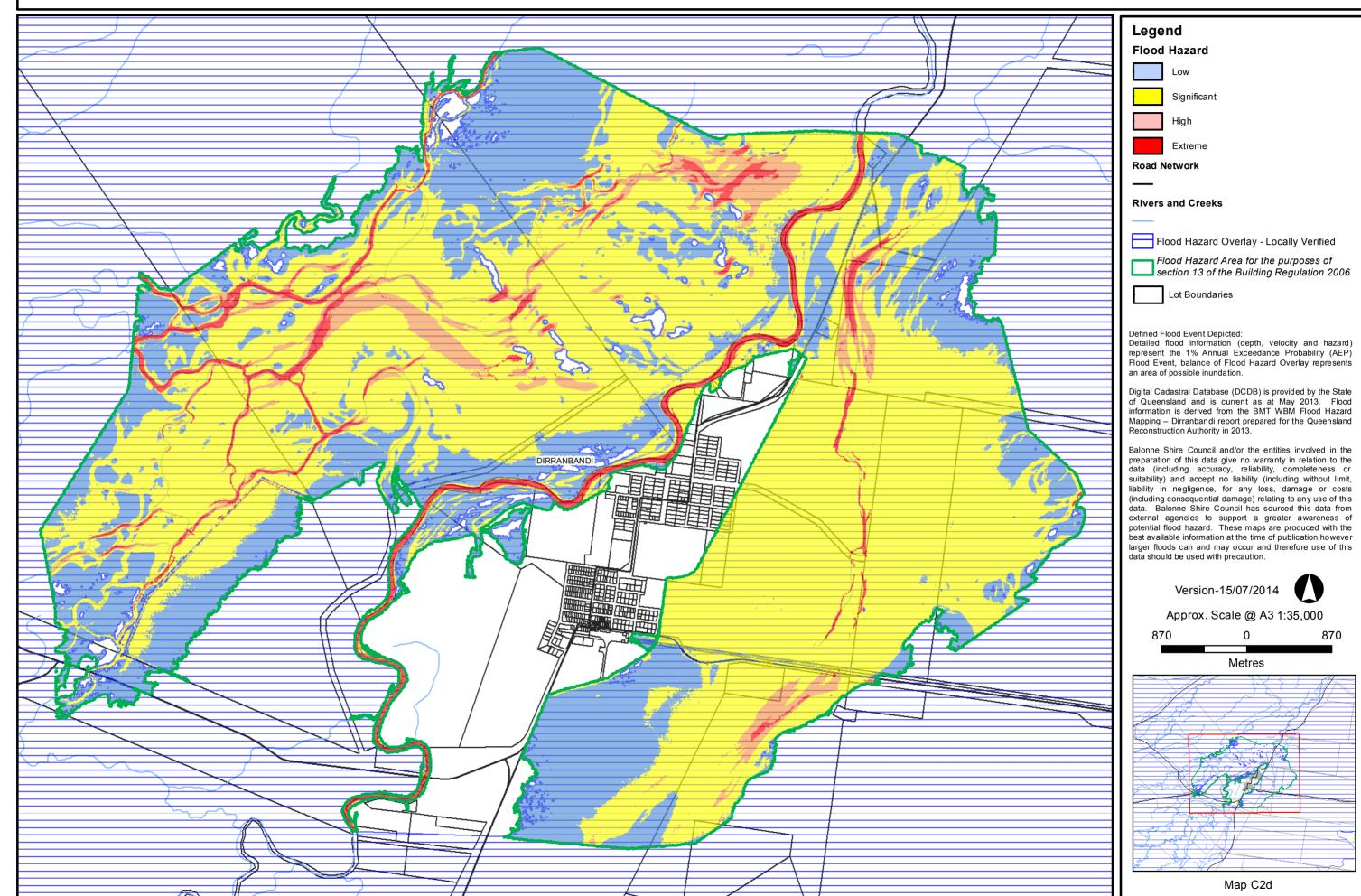
# BALONNE SHIRE COUNCIL MAP C2C - FLOOD VELOCITY - DIRRANBANDI





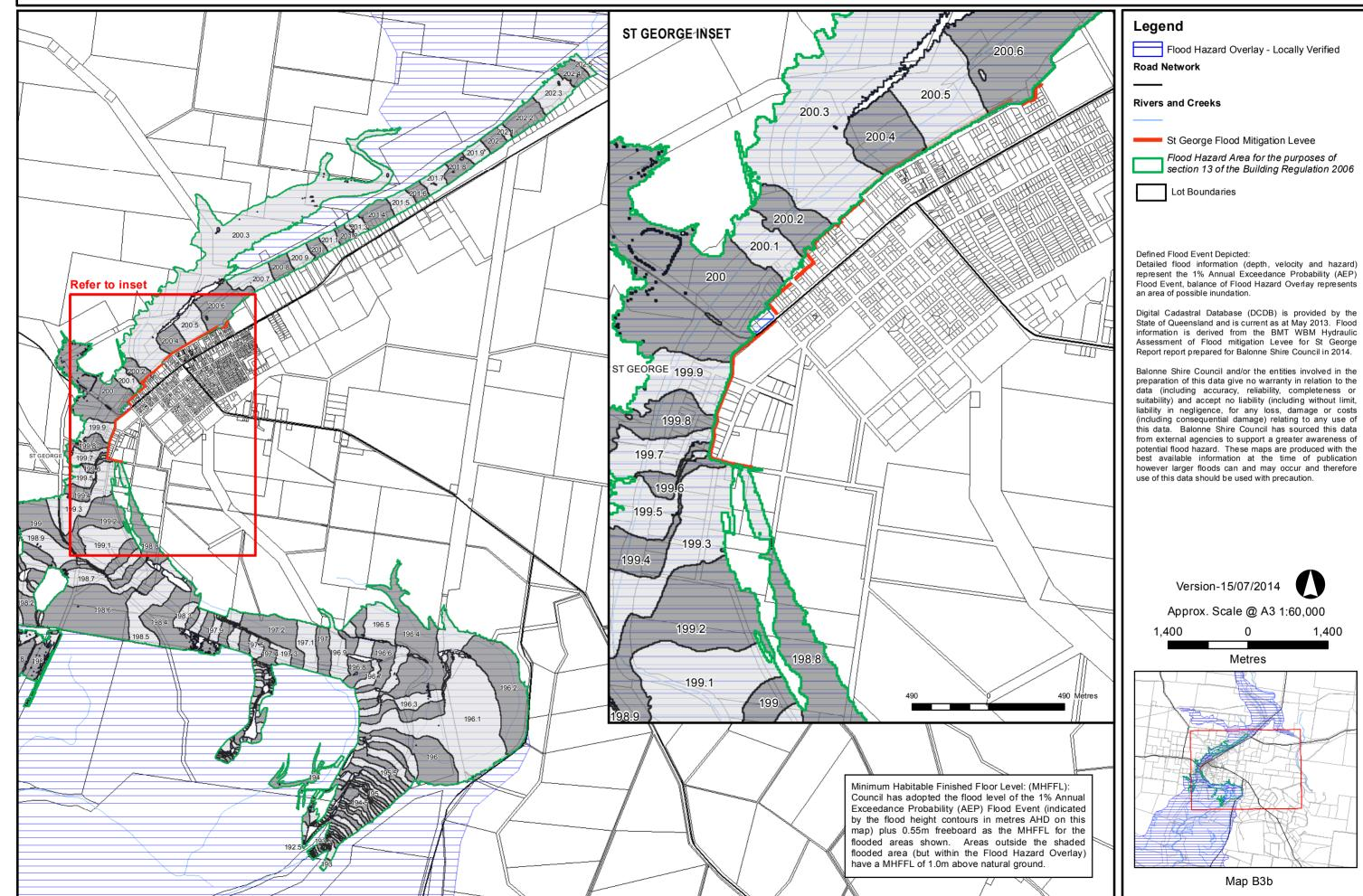
# BALONNE SHIRE COUNCIL MAP C2D - FLOOD HAZARD - DIRRANBANDI





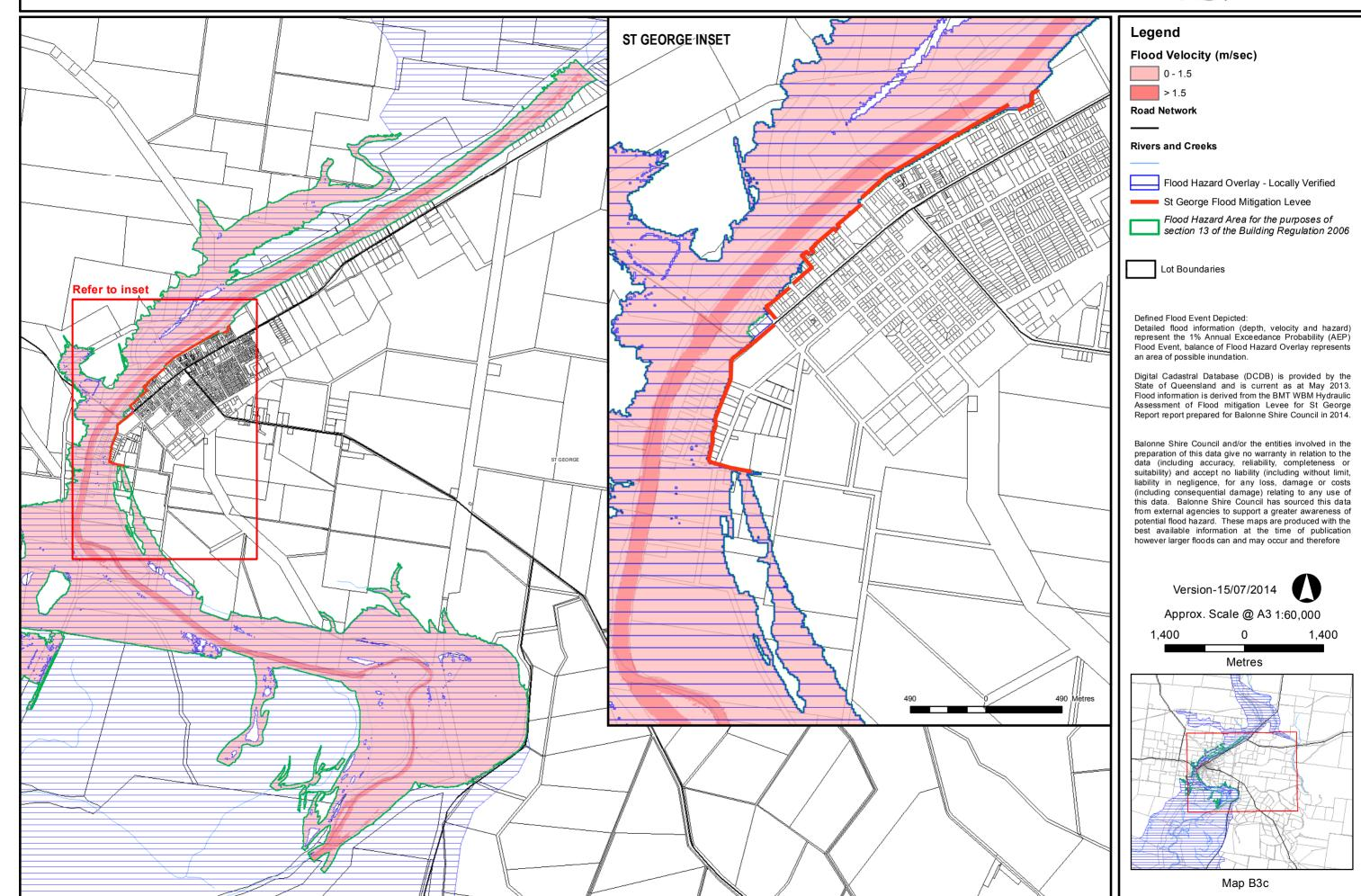
#### BALONNE SHIRE COUNCIL MAP B3B - MINIMUM HABITABLE FINISHED FLOOR LEVELS - ST GEORGE





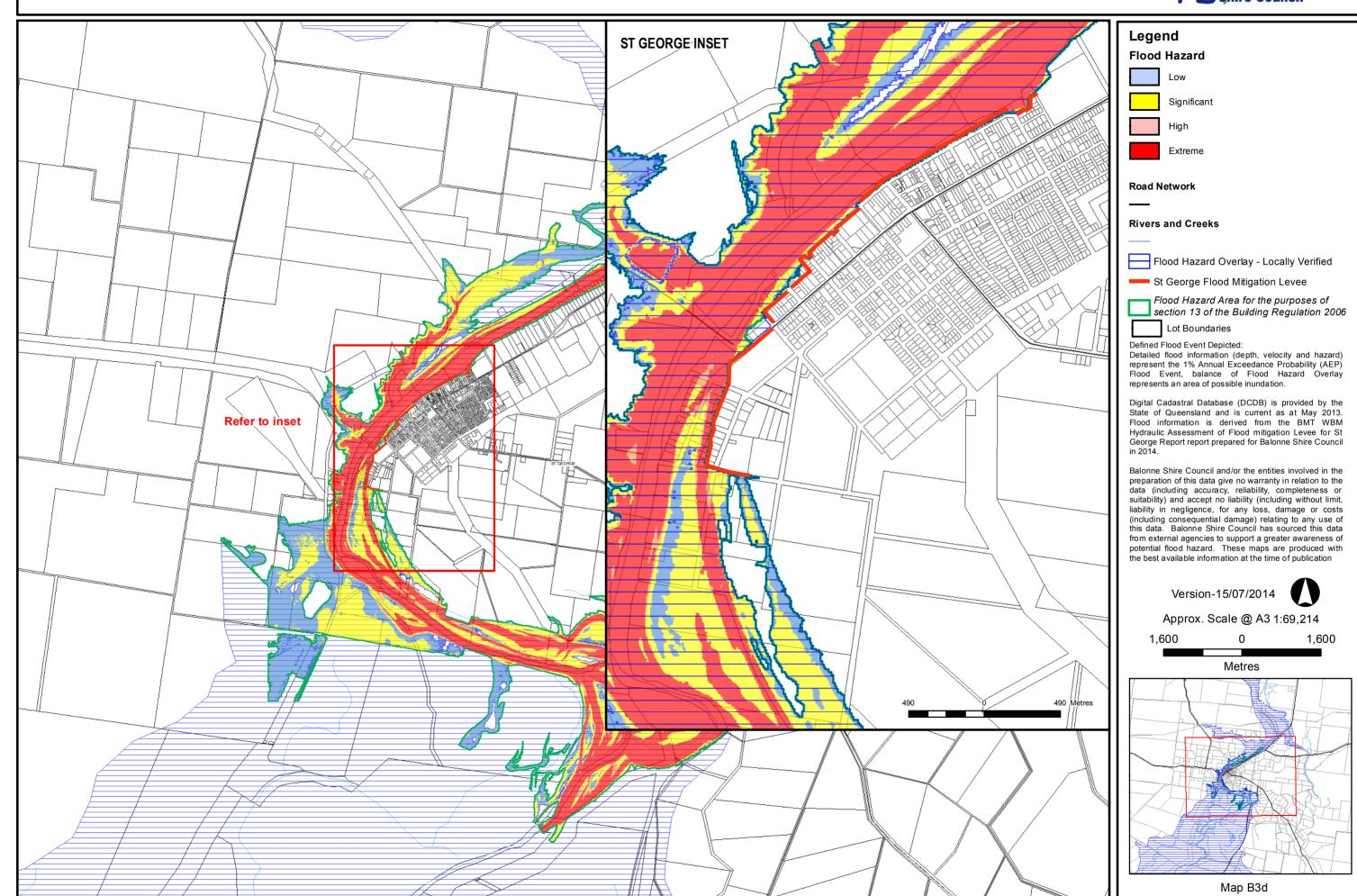
#### BALONNE SHIRE COUNCIL MAP B3C - FLOOD VELOCITY - ST GEORGE





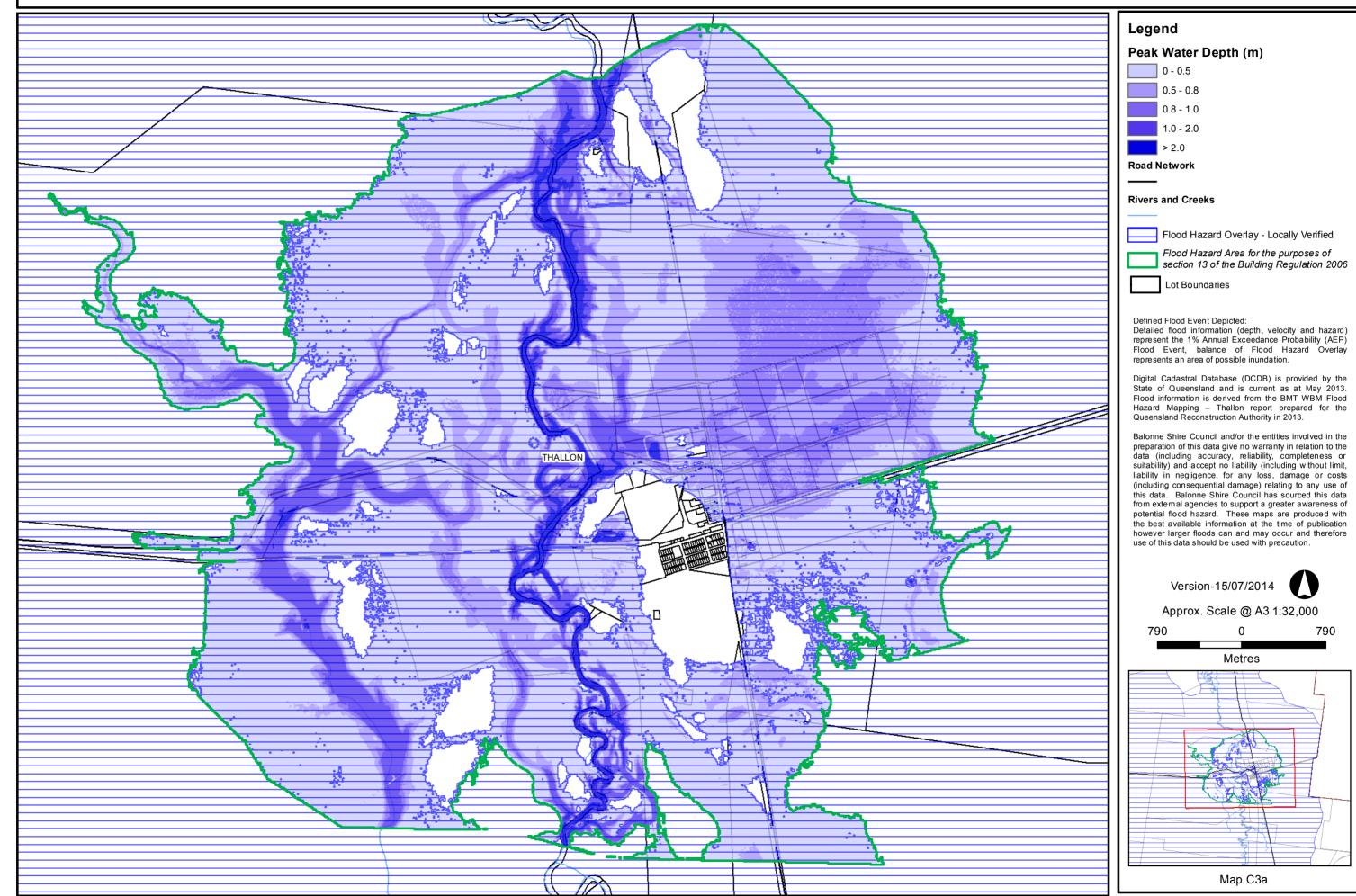
## BALONNE SHIRE COUNCIL MAP B3D - FLOOD HAZARD - ST GEORGE





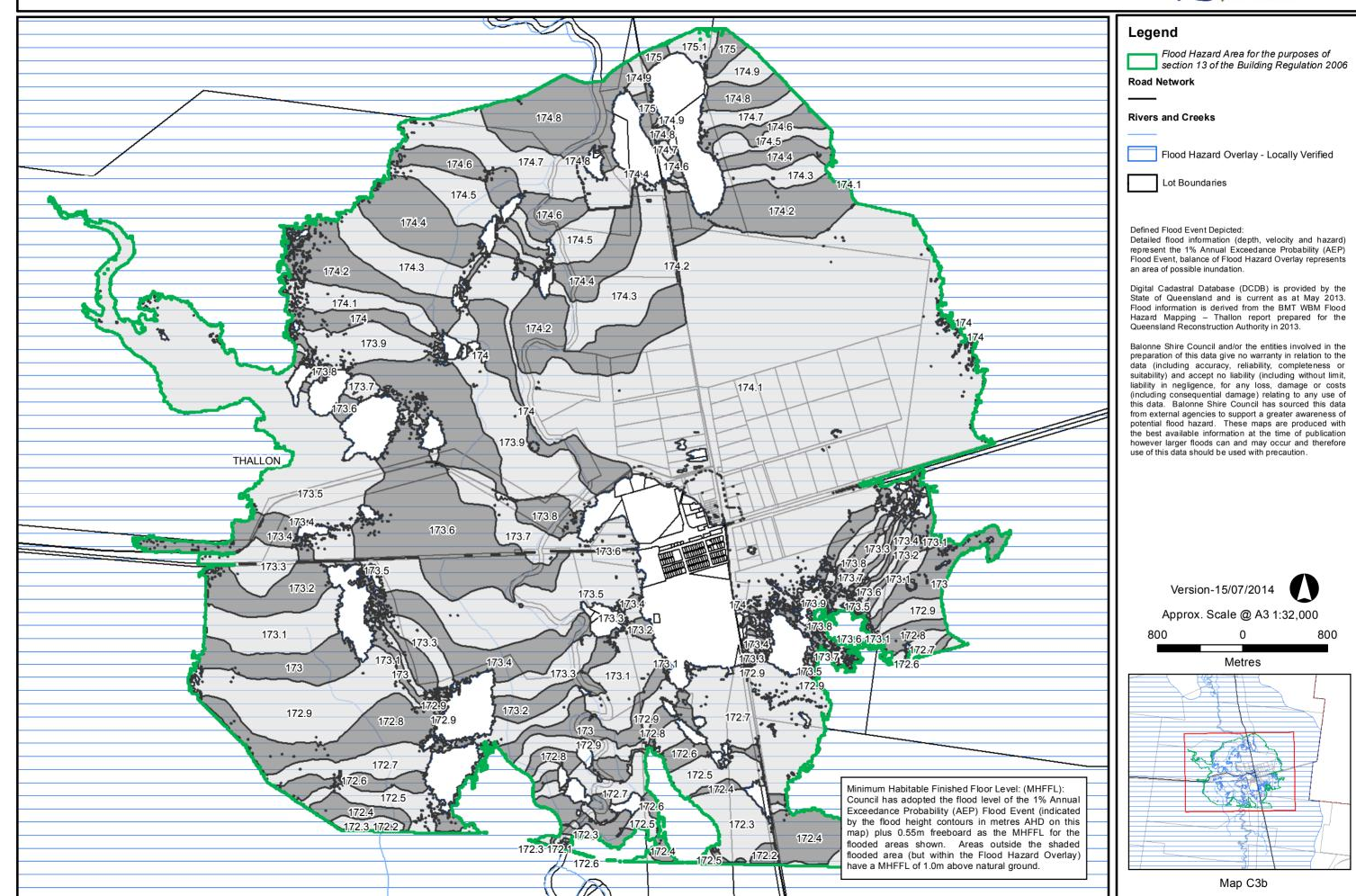
# BALONNE SHIRE COUNCIL MAP C3A - DEFINED FLOOD LEVEL - THALLON





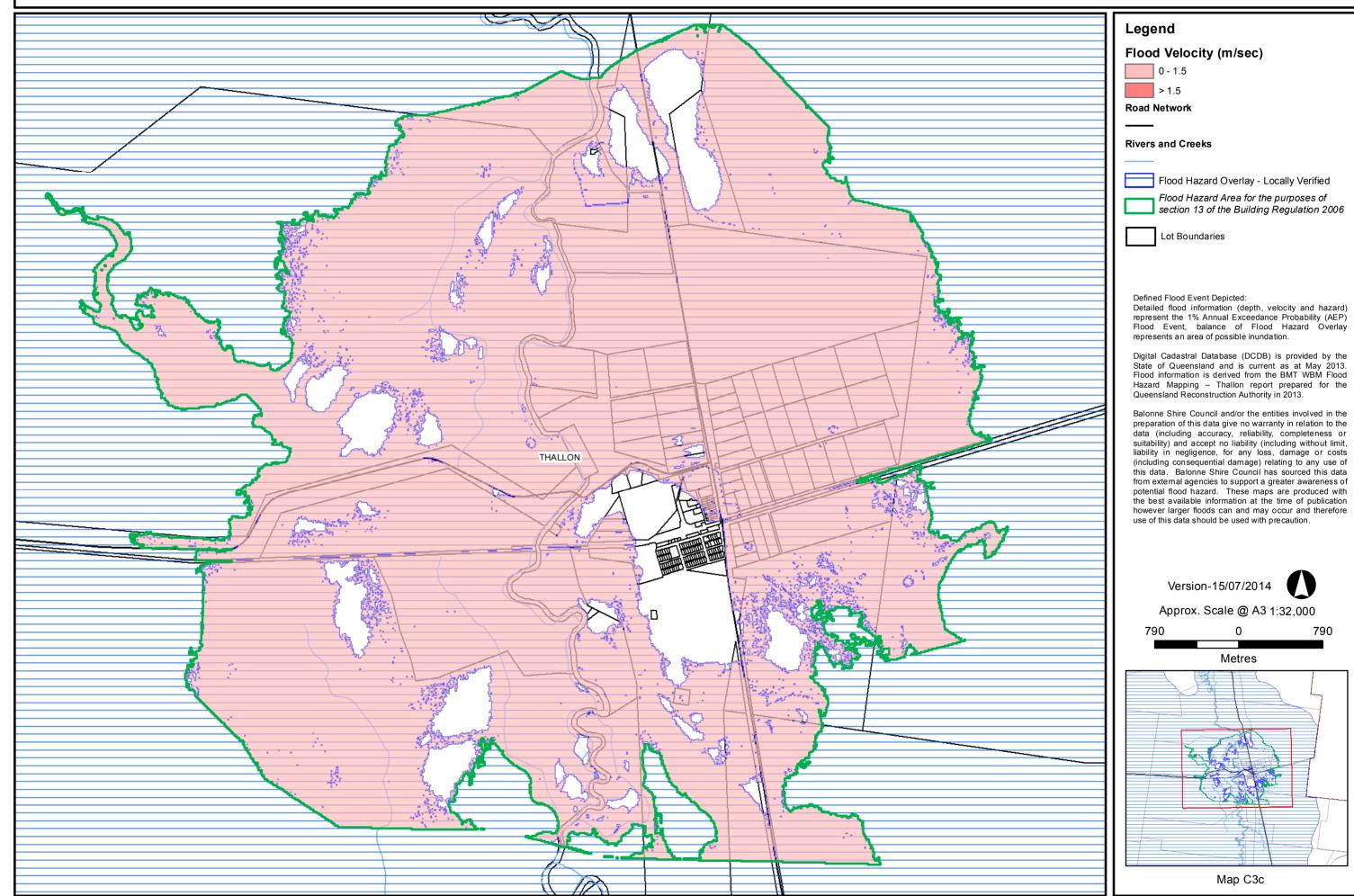
#### BALONNE SHIRE COUNCIL MAP C3B - MINIMUM HABITABLE FINISHED FLOOR LEVELS - THALLON





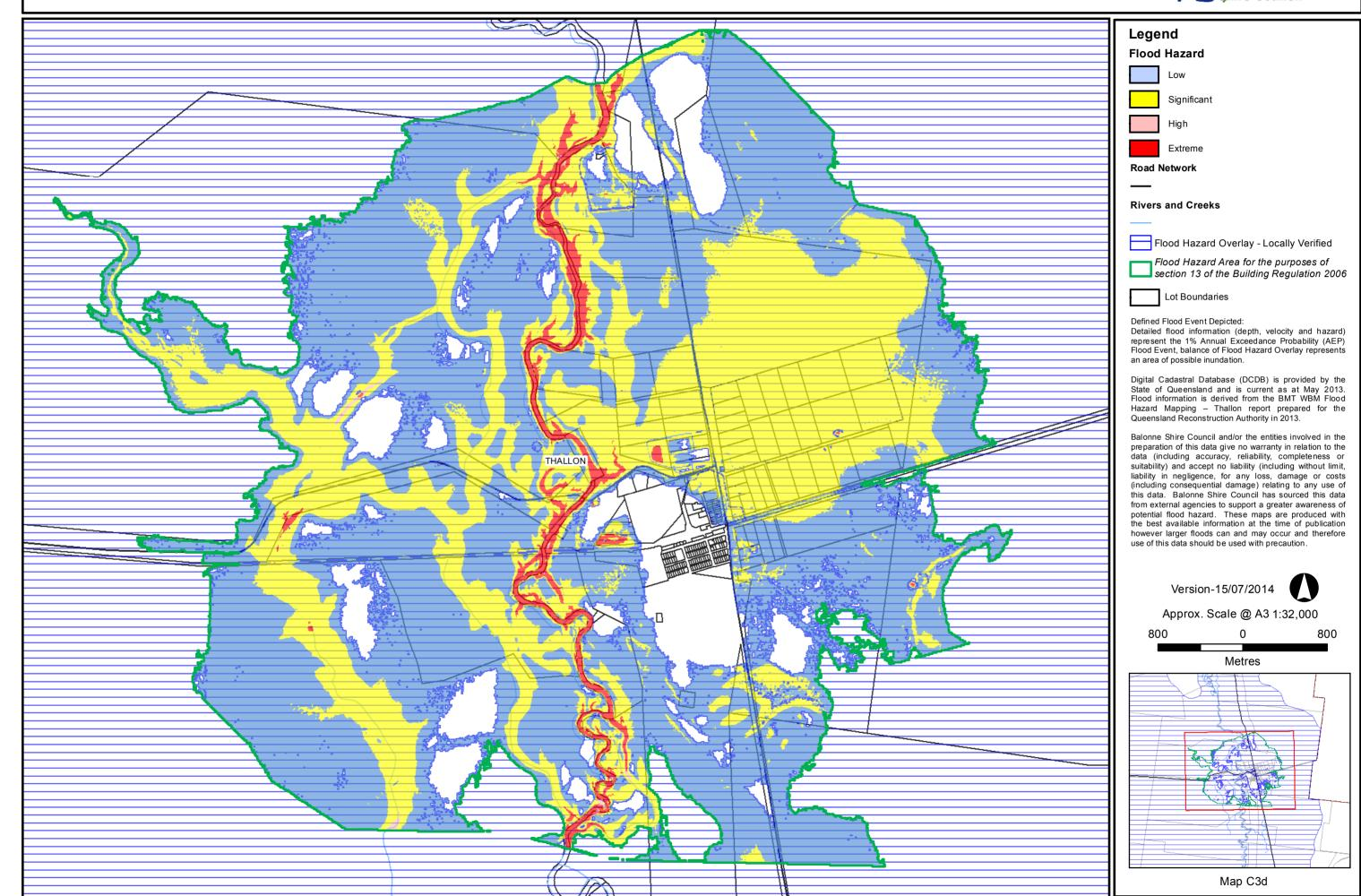
## BALONNE SHIRE COUNCIL MAP C3C - FLOOD VELOCITY - THALLON





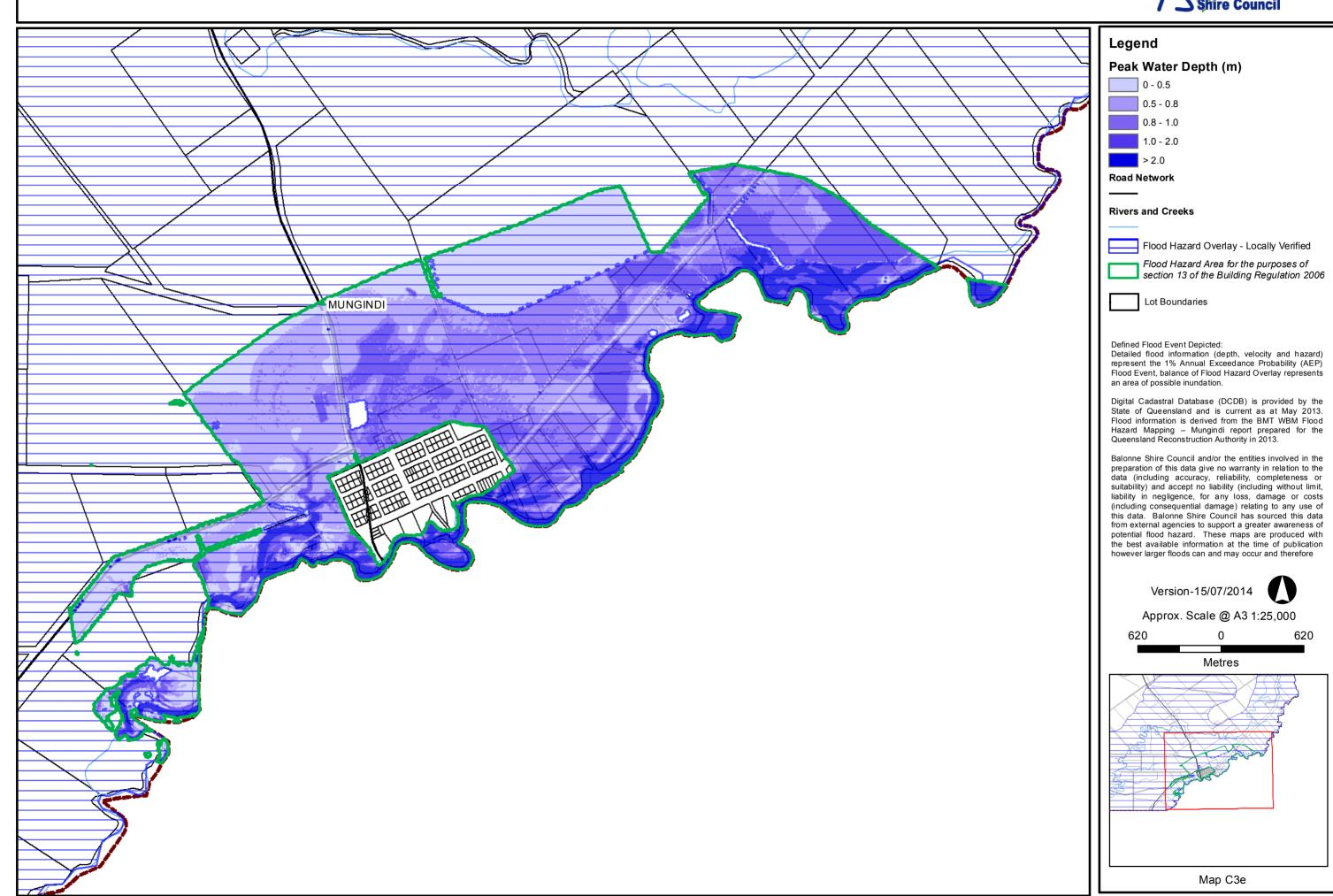
## BALONNE SHIRE COUNCIL MAP C3D - FLOOD HAZARD - THALLON





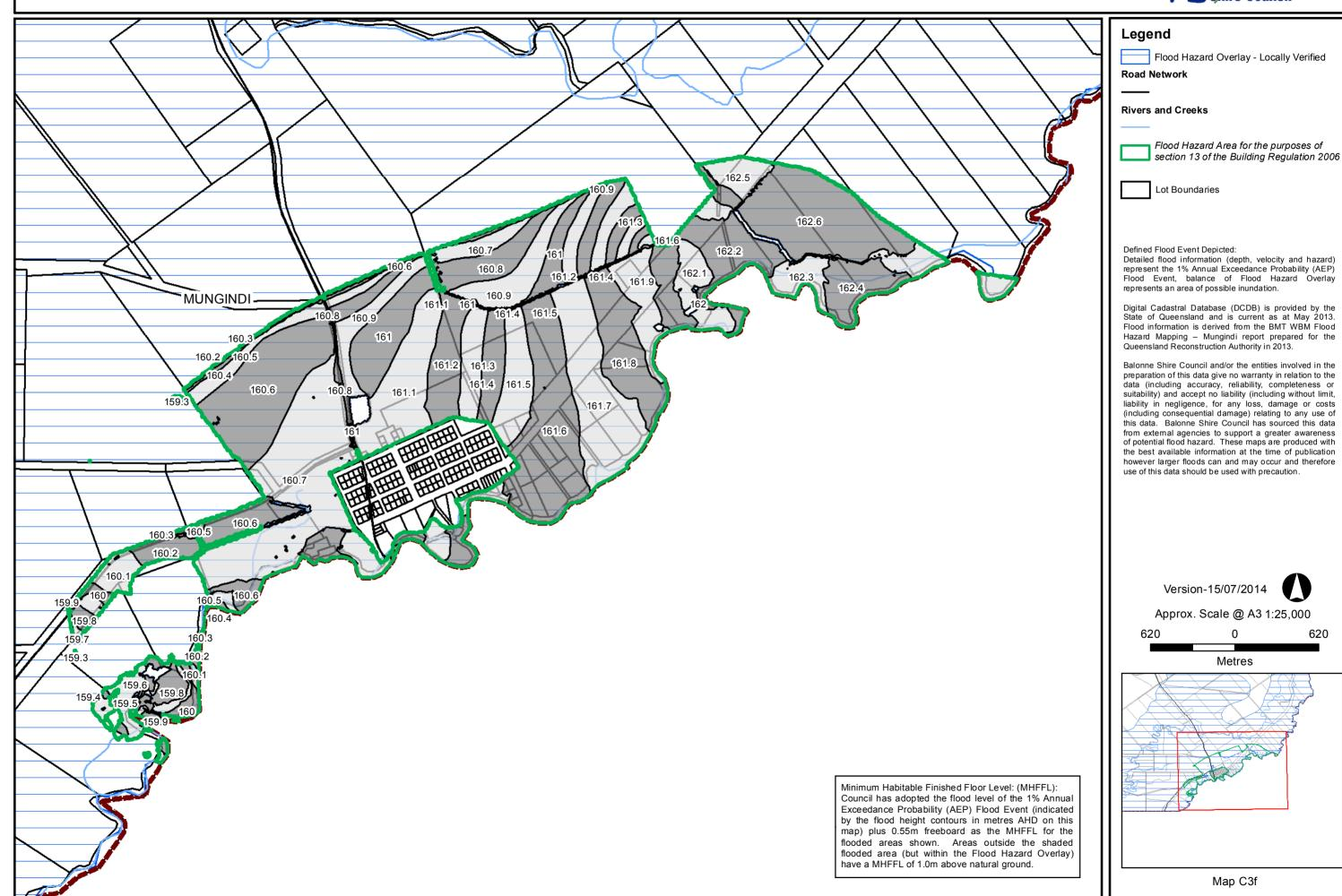
#### BALONNE SHIRE COUNCIL MAP C3E - DEFINED FLOOD LEVEL - MUNGINDI





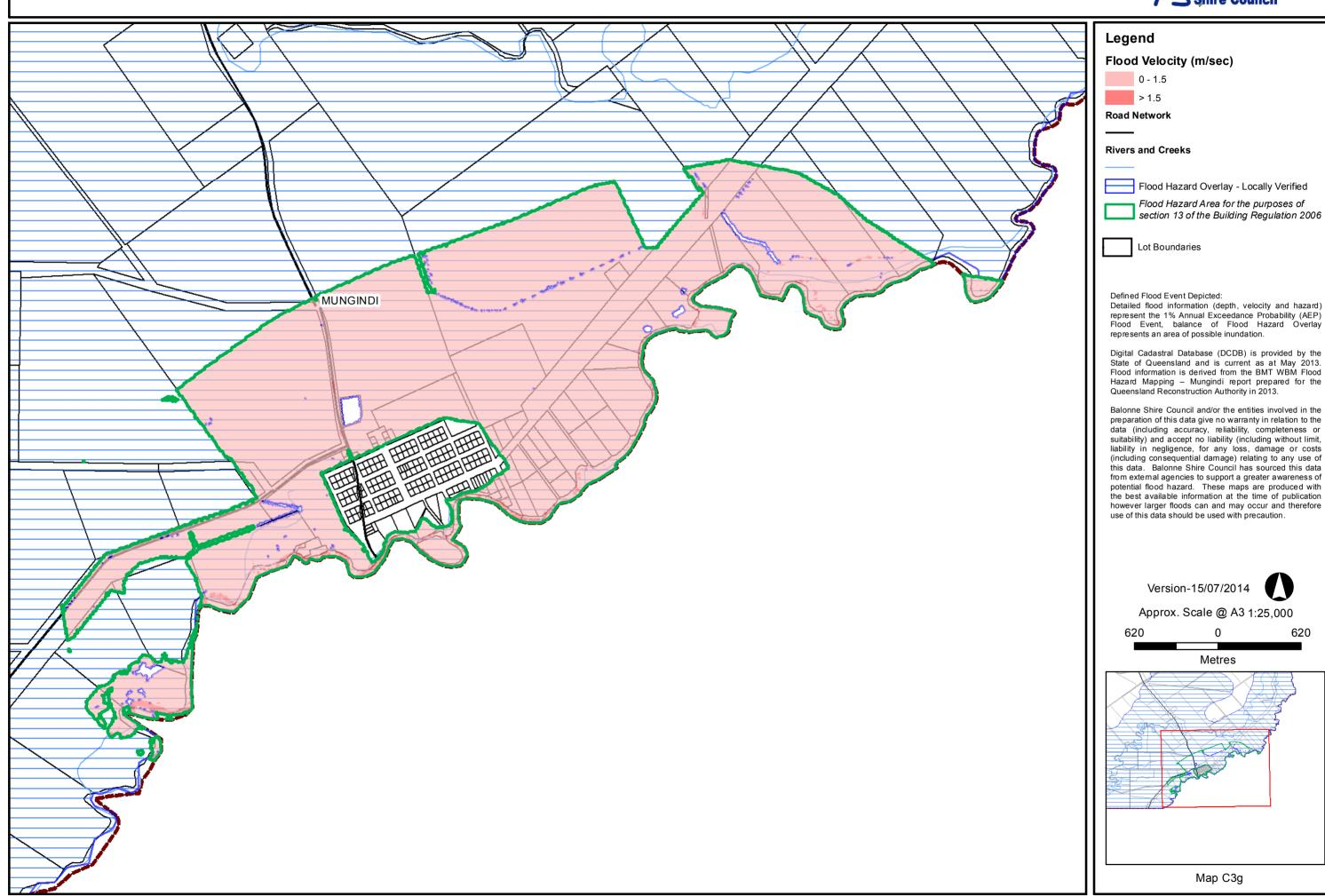
#### BALONNE SHIRE COUNCIL MAP C3F - MINIMUM HABITABLE FINISHED FLOOR LEVELS - MUNGINDI





#### BALONNE SHIRE COUNCIL MAP C3G - FLOOD VELOCITY - MUNGINDI





#### BALONNE SHIRE COUNCIL MAP C3H - FLOOD HAZARD - MUNGINDI



