



# DIRRANBANDI RAIL & RIVER MASTER PLAN

Prepared for

### **DIRRANBANDI ARTS COUNCIL**

Ву

### ZEN LANDSCAPING QUEENSLAND

Metal Art and Landscaping

m. 0402 908 575 w. zenmetalart.com e. kev.fowler@bigpond.com.au

### PORTER DESIGNS

Personally Tailored Garden Designs

a. 57 The Boulevard Albany Creek, QLD, 4035 m. 0432 960 817 w. porterdesigns.com.au e. mail@porterdesigns.com.au

# TABLE OF CONTENTS

| 1.0 | INTRODUCTION                                  | 4  |
|-----|---|----|
|     | Scope & Purpose                               | 4  |
|     | Objectives                                    | 5  |
|     | Workshop Summery                              | 1  |
| 2.0 | ANALYSIS                                      | 6  |
| 3.0 | OPPORTUNITIES                                 | 12 |
|     | Key Placemaking Opportunities for Dirranbandi | 12 |
|     | Key Placemaking Opportunities for Precinct    | 13 |
| 4.0 | MASTER PLAN                                   | 14 |
|     | Vision  | 14 |
|     | Concept Plan West                             | 15 |
|     | Concept Plan Central                          | 16 |
|     | Concept Plan East                             | 17 |
|     | Activity Map                                  | 18 |
|     | Stages of Implementation                      | 19 |
| 5.0 | PRECEDENT IMAGES                              | 20 |
| 6.0 | PLANT PALETTE                                 | 26 |
| 7.0 | MATERIALS & FURNITURE PALETTE                 | 28 |
| 8.0 | COST PLAN                                     | 30 |

### 1.0 INTRODUCTION

Life is dandy living in Dirranbandi! There are many stories to be discovered in the town of Dirranbandi from local legends, railway history, early settlers, agriculture and more. Dirranbandi is located in the shire of Balonne within South West Queensland and is half way between St George and the New South Wales border. It is an hour's drive from St George and a 6.5 hour drive (565km) to Brisbane. Dirranbandi is a gateway township to Queensland via the Castlereagh Highway, that runs straight through the heart of town and the Rail and River precinct. The town is also on the Narran River, a tributary of the Balonne River that is part of the Murry-Darling Basin system.

Dirranbandi is largely a farming community. Close to the town to the south west lies Cubbie Station, the largest cotton producing property in the southern hemisphere. The local population of Dirranbandi swells with seasonal pickers during harvest at Cubbie and surrounding farms.

In 1913 the railway line to Dirranbandi was opened and soon became the life blood of the community. Dirranbandi was the end of the line as the developers considered there to be too many river crossings to extend the line further. The rail line had the honour of being the destination for the last mail train to operate in Australia. The line was closed in 2010 from Thallon to Dirranbandi, since then the line has been extensively damaged during the 2011 flood.

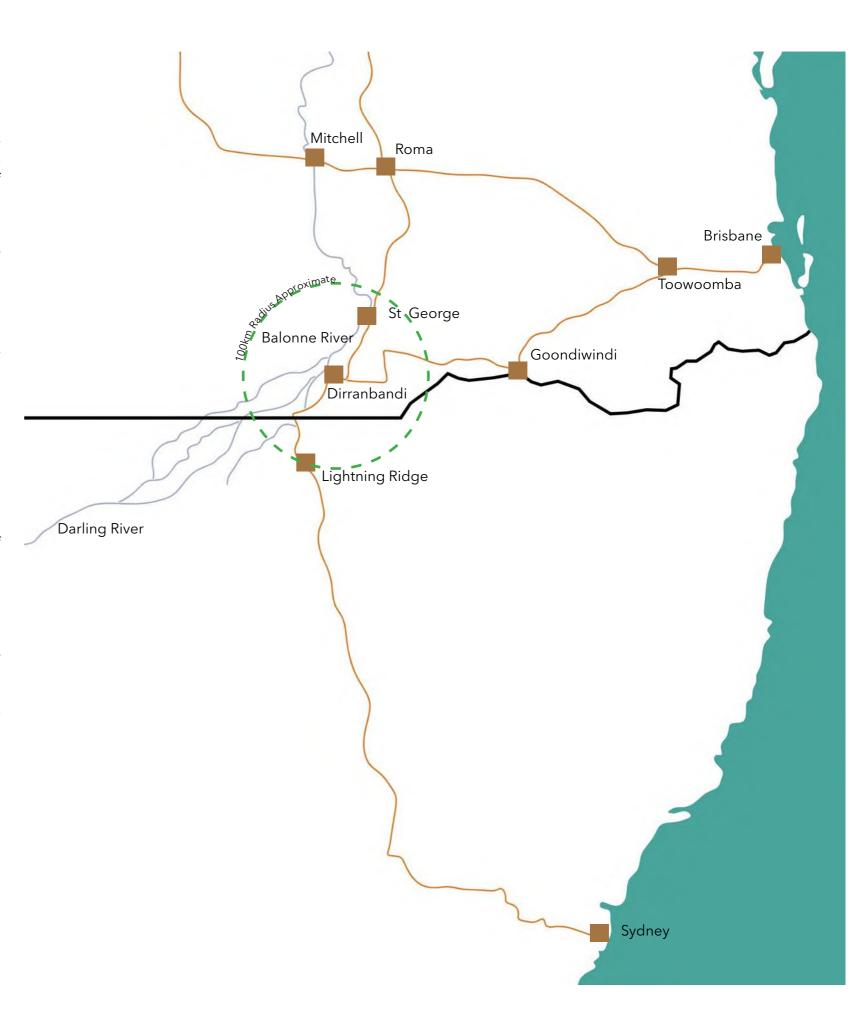
#### **SCOPE & PURPOSE**

The purpose of this document is to provide the Dirranbandi Arts Council, the town's community, and the Balonne Shire Council with a master plan concept. A plan that will guide future works to preserve, promote and rejuvenate Dirranbandi's Rail and River precinct. This plan aims to provide an appropriate balance between the recreational, environmental, historical, tourism, economic development and commercial aspirations of the local community and visitors.

#### **OBJECTIVES**

The primary objective is to provide a variety of 'opportunities' through the development of the Rail and River precinct that will add character and amenity to encourage local engagement and tourism.

Dirranbandi is a gateway township to Queensland via the Castlereagh Highway and with additional features and enhancements has the potential to become a feature 'destination' for the Balonne Shire.



© Zen Landscaping Queensland & Porter Designs ISSUE A 02/06/2016 16PD003

#### **WORKSHOP SUMMERY**

Two workshops were held with the Dirranbandi community, both workshops were fun and productive. The first two workshop activities were mapping existing places of interest at a town size scale and a then at a precinct scale. The following activities explored the Rail and River precinct, brainstorming what is missing, community needs, activities locals and tourists would like to do and what stories would like to be shared. An exciting array of ideas were discussed, bellow is a summary of the main ideas.

#### WHAT IS MISSING

- Connectivity between the precinct and the rest of the town
- Way finding signage for the town directions to river
- Performance stage
- Shade and seating
- Drinking water
- Lighting
- Indigenous stories and sculptures
- Colour
- Gardens bird attracting gardens
- Large sculptures and water sculptures
- Art gallery

#### WHAT THE COMMUNITY NEEDS

- A community hub
- An attraction that will encourage tourists stop for longer
- An attraction that will be a destination for tourism
- Event space
- Performance area amphitheater
- Playground
- Decent public toilets
- A website to advertise Dirranbandi

#### **ACTIVITIES FOR LOCALS AND TOURISTS**

- Bush poetry
- Meeting place
- Have open air events festivals, music concerts, markets...
- Interactive things to engage kids and adults
- Tell stories of Dirranbandi
- Viewing platform
- Quiet places for reflection
- Workshops including Men's Shed
- Bush walking
- Finding sculptures exploration

#### STORIES TO BE SHARED

- Cubbie Station
- Railway
- Early settlers
- Agriculture
- Indigenous
- Seasons of extremes
- Local characters
- War
- Horses
- Machinery









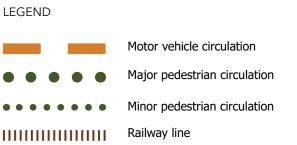


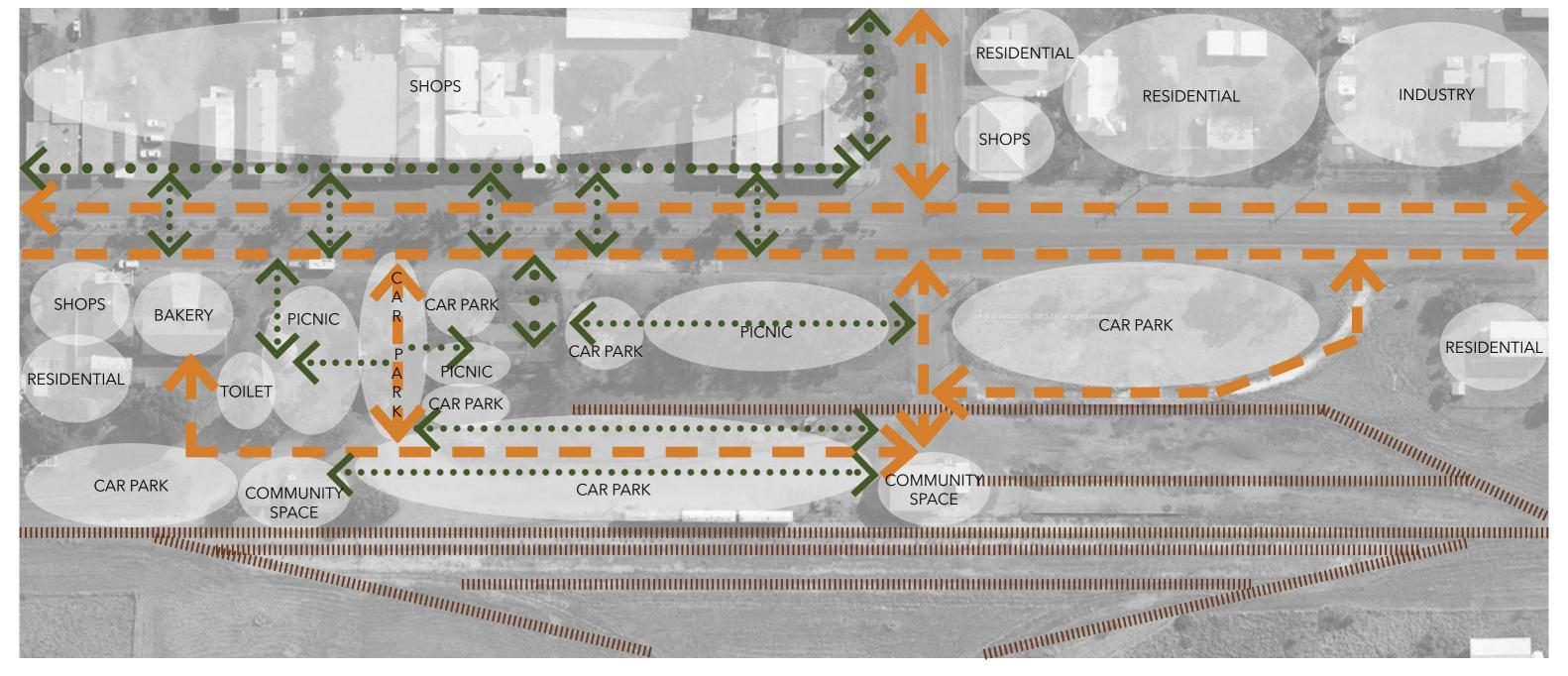




## 2.0 ANALYSIS

The Rail and River precinct is located within the heart of town, with the main shops and local pub across the road. As the precinct's main use was a railway yard exporting and importing goods, ease of vehicle circulation was maximised. Resulting in the precinct currently being heavily dominated by motor vehicle circulation and car parks. Pedestrian circulation and vehicle movement is not separated throughout the precinct as there was no need when it was a working railway yard. To use the precinct at a pedestrian scale, vehicle movement will need to be changed to make pedestrian movement a priority. Along the main street there is no designated pedestrian crossing over the highway. Picnic areas in the precinct are disconnected and scattered as these were parklands surrounding the railway yard. Now that the precinct is a combined parkland the picnic spots seem even more disconnected. The existing picnic tables within the area could take better advantage of the shady trees. Wayfinding signage for Dirranbandi is not easily found, the largest map in the precinct seems to advertise the surrounding townships more than Dirranbandi itself.




























Public toilets

























## 3.0 OPPORTUNITIES

#### KEY PLACEMAKING OPPORTUNITIES FOR DIRRANBANDI

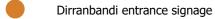
Dirranbandi has an exciting and unique foundation on which to build upon. Enhancing existing places of interest (identified during the community workshops) has the potential to develop a unique destination for the Balonne Shire. Key opportunities include:

- Enhance access to river for recreation fishing and water sports
- Improve existing parklands beside river
- Rejuvenate existing railway yard into an interactive and multipurpose parkland precinct
- Provide a Levee and River walk
- Create a railway walk to the end of the turn around line
- Enhance existing streetscape
- Implement town signage to improve the entrance of Dirranbandi
- Improve wayfinding signage for locals and tourists





#### LEGEND



Wayfinding signage

Stage 1 main street rejuvenate streetscaping

Stage 2 rejuvenate streetscaping

Parkland

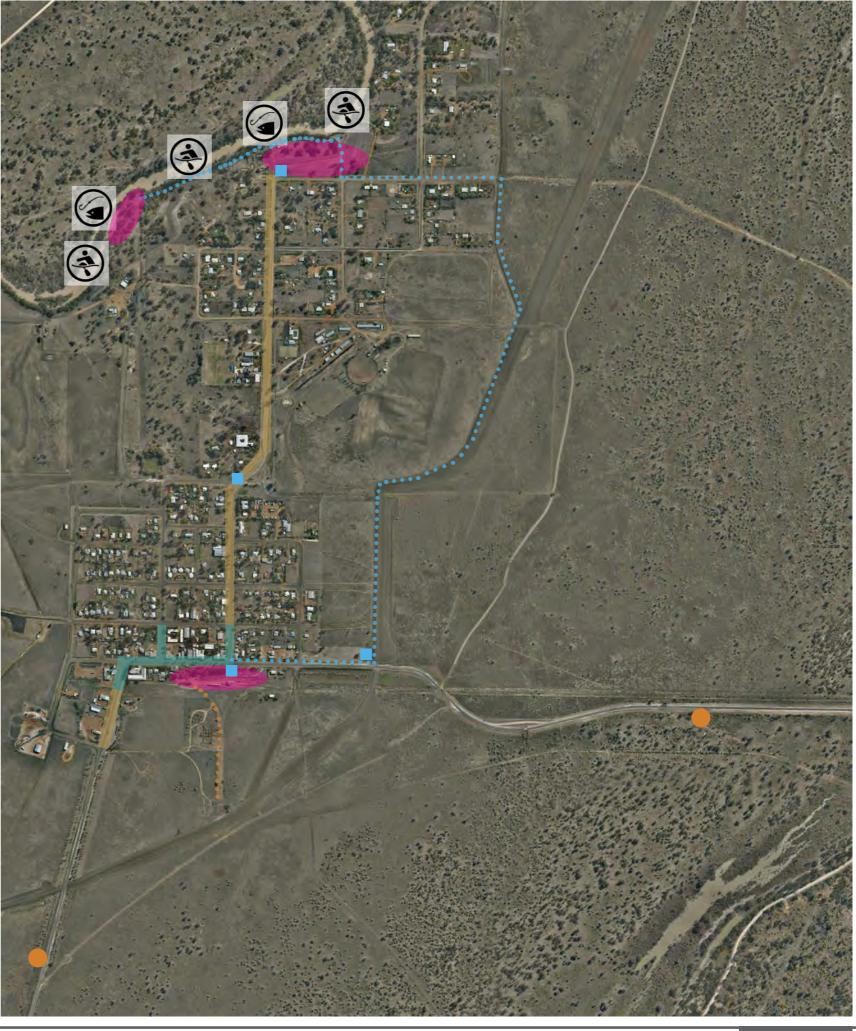
Water sports - canoe hire

• • • • Levee & River walk

• • • • • Railway walk

Fishing



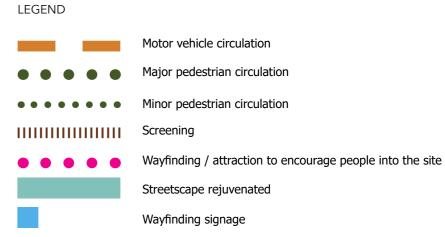


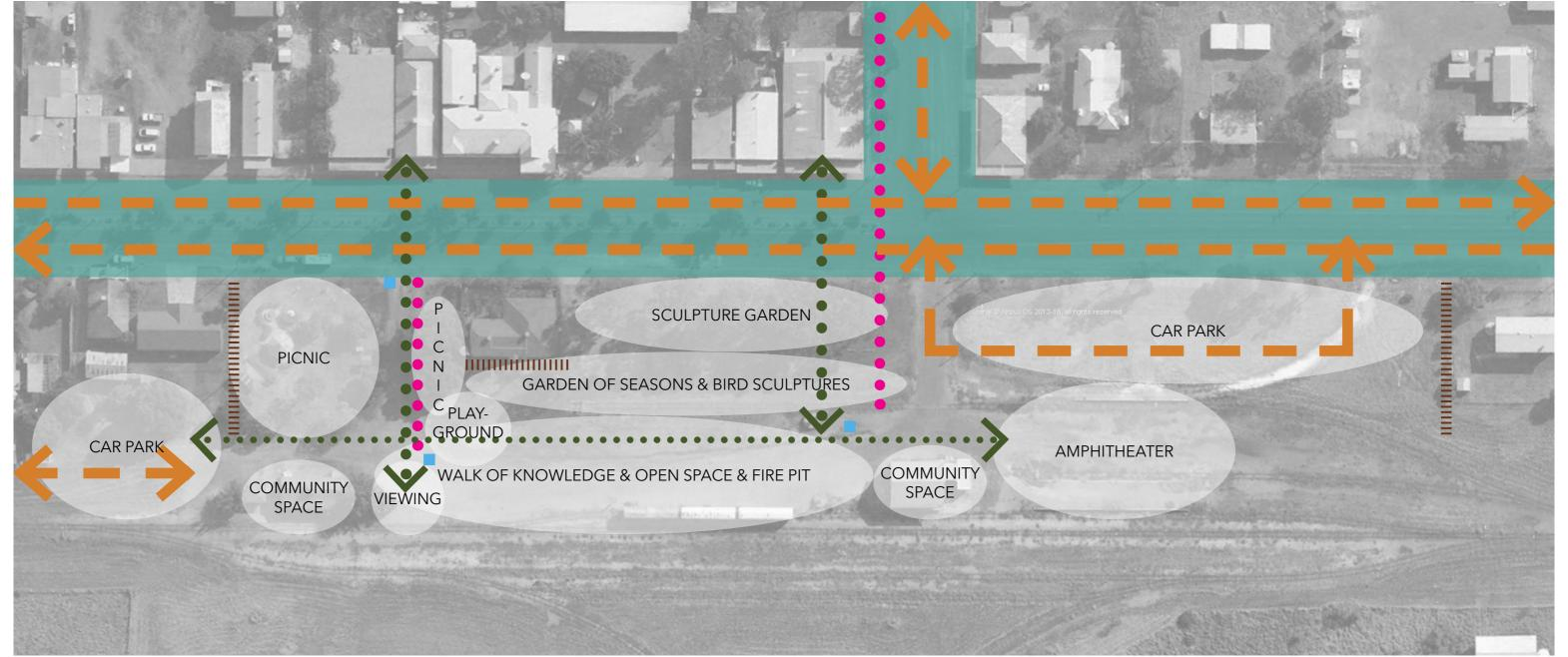
ISSUE A 02/06/2016

#### KEY PLACEMAKING OPPORTUNITIES FOR PRECINCT

The River and Rail precinct has an exciting and unique foundation on which to build upon. Enhancing existing areas and creating new experiences has the potential to develop a unique destination for the Balonne Shire. Key opportunities include:

- Improve pedestrian circulation by redirecting motor vehicle circulation , creating a more pedestrian friendly precinct
- Enhance the landscape amenity and character with additional planting, screening, signage, lighting and furniture
- Provide complimentary activities for all age groups and interests
- Enhance existing buildings/structures to create a more aesthetically pleasing character and identity
- Maintain community spaces to meet, create and connect
- Enhance existing streetscape





## 4.0 MASTER PLAN

#### **VISION**

- Create a unique destination for the Balonne ShireProvide a place for the local community to play, relax and connectAttract tourists to Dirranbandi and encourage them to stay longer
- Enhance the existing and intertwine new elements to create a dynamic and interactive precinct



### CONCEPT PLAN WEST



- 1 Entrance to locals access only car park
- 2 Pedestrian path
- Garden with feature tree to enhance the entrance to town
- Garden with feature tree to enhance the entrance to town
   Garden with feature trees to enhance the
- streetscape
- 6 Entrance to locals only car park

#### CONCEPT PLAN CENTRAL



- 8 Garden beds within medium strip
- 9 Raised pedestrian crossing
- 10 Signage with map of Dirranbandi
- Balonne
- 12 Existing statue
- 14 Relocated entrance to existing 18 Building relocated from show-
- - Ramp access to parcels office with landing deck

    Picnic tables and shelter
- Toilets to be painted to match surrounding buildings

  Extend paver path and shift paved area to the side
  - grounds as a viewing room

- 21 Arbour with vines growing over 25 Access path to back of RTC
- 22 Painted poles

- picnic tables
- 24 Seasonal billabong with relocated bird sculptures
- building 26 Playground
- Walk of knowledge with shelinformation
- 29 Fire pit with painted poles

30 Sculpture garden

- telling stories of seasons
- 28 ters displaying motion activated 32 Opens space for markets, open 36 Wayfinding signage air events and sports
  - Relocated cubbie station mon-33 Existing gantry ument
  - Sculpture to replicate large water tank 38 Painted poles

### **CONCEPT PLAN EAST**



- 39 Painted poles
- 40 Bollards
- 41 Wayfinding signage
- Community to decide on use maybe men's shed?
- Signage on building with name 46 Amphitheater 'Dirranbandi Rail and River'
- 44 Additional toilet block
- 45 Platform to be used as a stage 49 Seating
- 47 Existing concrete wall
- 48 Seating and sun beds
- 52 Garden to create street appeal and create an entrance 53 Planting to create screening
- 50 Seating with tables under trees

ISSUE A 02/06/2016

#### **ACTIVITY MAP**





Parking



Community Space Art gallery /craft room / men's shed



Wayfinding singage / sculpture



Playground



Walk of Knowledge Dirranbandi stories over time



Sculpture garden



ISSUE A 02/06/2016

Amphitheater

Picnic area



Viewing platform



Open space Sports / markets



Seasons walk Place for bird sculptures



Community fire pit Bush poetry nights / indigenous community area

#### STAGES OF IMPLEMENTATION

The suggested stages are in no particular order of implementation. The community and stakeholders are free too chose the order in which to develop the precinct. The stages can also be grouped together and developed together.



NTS


- 1 Streetscape
- 2 Rotunda and surrounding picnic area
- Ramp to parcels office and relocation of lunch room from show ground

  6 Fire pit and open space
- Locals car park, RTC precinct, arbour, deck, playground and billabong
- Garden with feature trees to enhance the streetscape

- 7 Walk of knowledge
- 8 Amphitheater, additional toilets, goods shed
- 9 Car park

# 5.0 PRECEDENT IMAGES











































Seating nodes






































Community gatherings





# **6.0 PLANT PALETTE**

















- ficus rubiginosa **Rusty Fig**
- Westringia "Zena"
  Zena Coastal Rosemary
- C Jacaranda mimosifolia Jacaranda
- Brachychiton populneus **Kurrajong**
- Olea europaea
  Common Olive
- Lagerstroemia indica x L. fauriei 'Sioux' **Crepe Myrtle**
- Lomandra longifolia 'Lime Tuff'
  Lomandra Lime Tuff
- Bambino bougainvillea
  Bougainvillea Dwarf
- Brachychiton rupestris **Queensland Bottle Tree**
- Pennisetum alopecuroides nafray **Nafray**
- Grevillea Copper Crest x Nectar Delight **Grevillea Carpet Layer**
- Banksia ericifolia
  Heath-leaved Banksia

ISSUE A 02/06/2016



ISSUE A 02/06/2016

# 7.0 MATERIALS & FURNITURE PALETTE





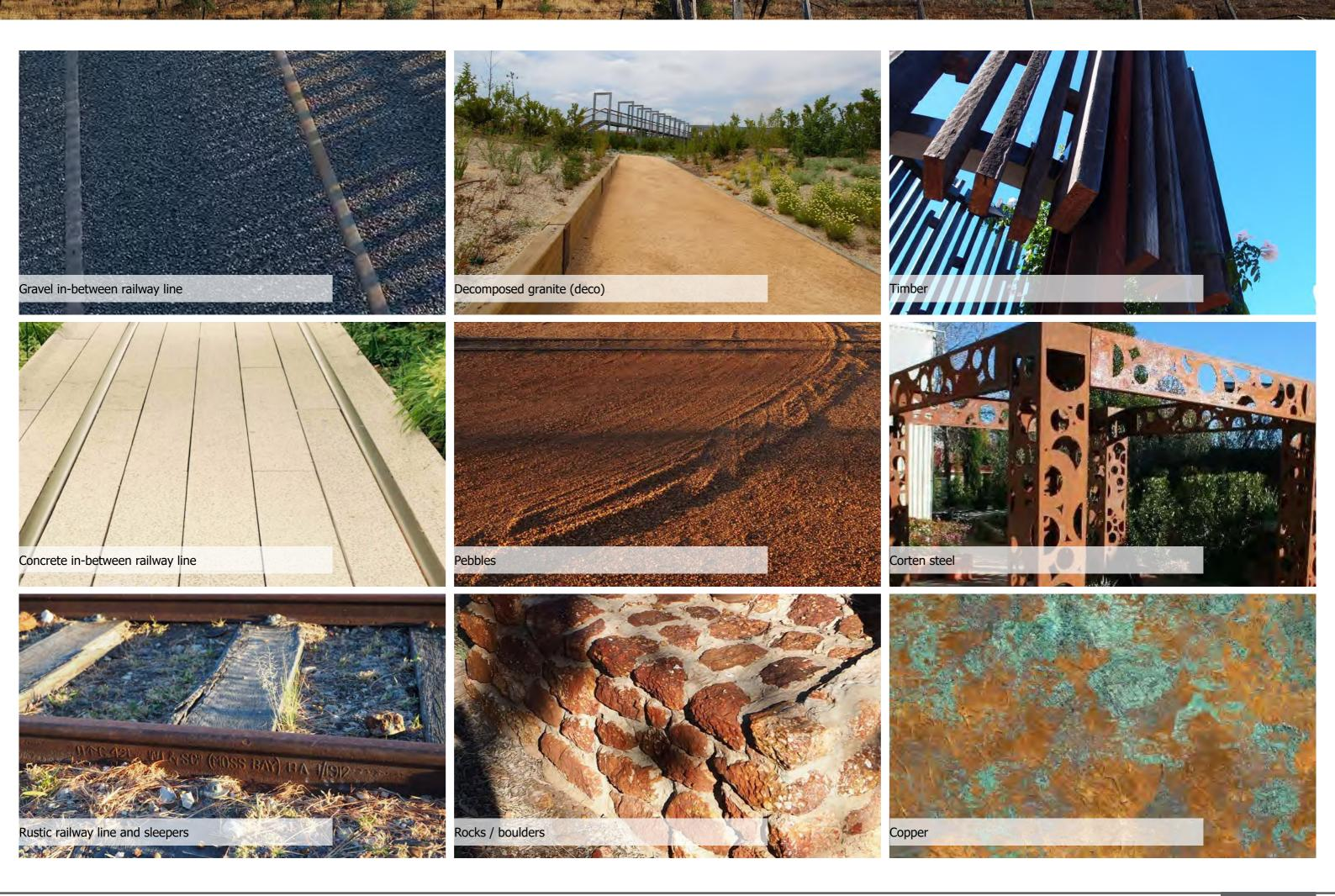












# 8.0 COST PLAN

